

## The New York City Council

City Hall New York, NY 10007

## Legislation Details (With Text)

File #: Res 1812-2021

Version: \* Name:

LU 849 - Landmarks, Glenmore Manor, Brooklyn (N

210254 ZRK)

Type: Resolution

Status: Adopted

In control:

Committee on Land Use

On agenda: 11/23/2021

Enactment date:

Enactment #:

Title: Resolution approving with modifications the decision of the City Planning Commission on Application

No. N 210254 ZRK, for an amendment of the text of the Zoning Resolution (L.U. No. 849).

**Sponsors:** Rafael Salamanca, Jr., Kevin C. Riley

Indexes:

Attachments: 1. Res. No. 1812, 2. September 23, 2021 - Stated Meeting Agenda with Links to Files, 3. Hearing

Transcript - Stated Meeting 9-23-21, 4. Calendar of the Landmarks, Public Sitings and Dispositions Subcommittee Meeting -October 13, 2021, 5. Calendar of the Subcommittee Meetings - October 25 and 26, 2021, 6. November 23, 2021 - Stated Meeting Agenda with Links to Files, 7. Hearing

Transcript - Stated Meeting 11-23-21, 8. LOCATING ENVIRONMENTAL REVIEW MATERIALS FOR CERTAIN LAND USE APPLICATIONS, 9. City Planning Commission Approval Letter, 10. Committee

Report, 11. Minutes of the Stated Meeting - November 23, 2021

	Date	Ver.	Action By	Action	Result
_	11/10/2021	*	Committee on Land Use	Approved by Committee with Modifications and Referred to CPC	
	11/23/2021	*	City Council	Approved, by Council	Pass

# THE COUNCIL OF THE CITY OF NEW YORK RESOLUTION NO. 1812

Resolution approving with modifications the decision of the City Planning Commission on Application No. N 210254 ZRK, for an amendment of the text of the Zoning Resolution (L.U. No. 849).

## By Council Members Salamanca and Riley

WHEREAS, New York City Department of Housing Preservation and Development, filed an application pursuant to Section 201 of the New York City Charter, for an amendment of the text of the Zoning Resolution of the City of New York, modifying Appendix F for the purpose of establishing a Mandatory Inclusionary Housing area, which in conjunction with the related actions would facilitate the development of a new approximately 204,000-square-foot mixed-use building with approximately 232 units of affordable housing and 19,000 square feet of commercial and community facility space within a project area generally bounded by Mother Gaston Boulevard, Glenmore Avenue, Liberty Avenue and Christopher Avenue in Brownsville, Brooklyn Community District 16 (ULURP No. N 210254 ZRK), (the "Application");

WHEREAS, the City Planning Commission filed with the Council on September 24, 2021, its decision dated September 22, 2021 (the "Decision") on the Application;

WHEREAS, the Application is related to applications C 210253 ZMK (L.U. No. 848), a zoning map amendment to rezone the project area from R6 to R7D/C2-4 and R7A/C2-4; C 210255 HAK (L.U. No. 850), an

#### File #: Res 1812-2021, Version: \*

urban development action area designation, project approval, and disposition of City-owned property to a developer selected by HPD; and C 210256 HUK (L.U. No. 851), an amendment to the Brownsville II Urban Renewal Plan;

WHEREAS, the Decision is subject to review and action by the Council pursuant to Section 197-d of the City Charter;

WHEREAS, upon due notice, the Council held a public hearing on the Decision and Application on October 13, 2021;

WHEREAS, the Council has considered the land use implications and other policy issues relating to the Decision and Application; and

WHEREAS, the Council has considered the relevant environmental issues, including the Negative Declaration issued on January 27<sup>th</sup>, 2021 (CEQR No. 20HPD089K (the "Negative Declaration").

#### RESOLVED:

The Council finds that the action described herein will have no significant impact on the environment as set forth in the Negative Declaration.

Pursuant to Sections 197-d and 200 of the City Charter and on the basis of the Decision and Application, and based on the environmental determination and consideration described in the report, N 210254 ZRK, incorporated by reference herein, and the record before the Council, the Council approves the Decision of the City Planning Commission with the following modifications:

Matter underlined is new, to be added;

Matter struck out is to be deleted;

Matter double struck out is old, deleted by the City Council;

Matter double-underlined is new, added by the City Council

Matter within # # is defined in Section 12-10:

\* \* indicates where unchanged text appears in the Zoning Resolution

\* \* \*

#### APPENDIX F

**Inclusionary Housing Designated Areas and Mandatory Inclusionary Housing Areas** 


\* \* \*

**BROOKLYN** 

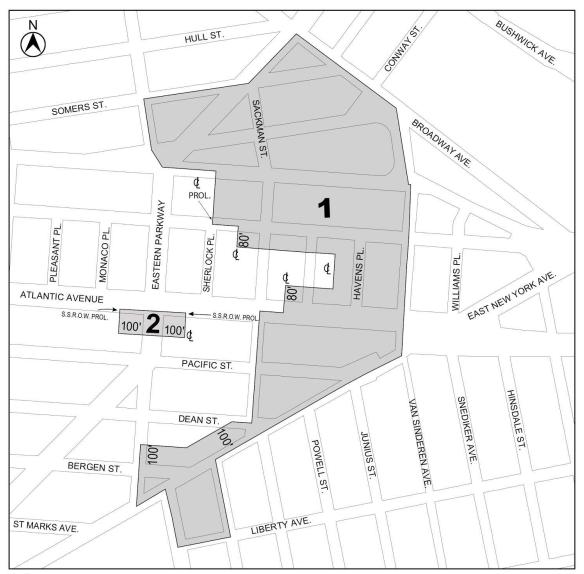
\* \* \*

**Brooklyn Community District 16** 

\* \* \*



File #: Res 1812-2021, Version: \*

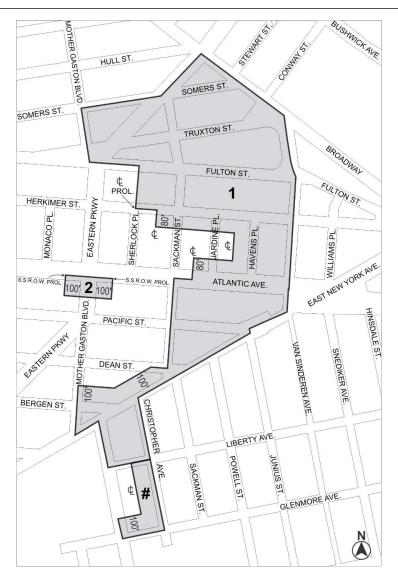


Mandatory Inclusionary Housing Program Area see Section 23-154(d)(3)

Area  ${\bf 1}-4/20/16$  MIH Program Option 1 and Deep Affordability Option

Area 2 — 5/24/17 MIH Program Option 1

## [PROPOSED MAP]



Mandatory Inclusionary Housing Program Area - see Section 23-154(d)(3)

Area 1 - 4/20/16 - MIH Program Option 1 and Deep Affordability Option

Area 2 - 5/24/17 - MIH Program Option 1

Area # - [date of adoption] - MIH Program Option 1 and Option 2 Deep Affordability Option

Portion of Community District 16, Brooklyn

\* \* \*

### Adopted.

Office of the City Clerk,}
The City of New York,} ss.:

I hereby certify that the foregoing is a true copy of a Resolution passed by The Council of The

File #: Res 1812-2021, Version: *						
City of New York on	, 2021, on file in this office.					
		City Clerk, Clerk of The Council				