

The New York City Council

City Hall New York, NY 10007

Legislation Details (With Text)

File #: Res 0965-2016 Version: * Name:

LU 321 - Zoning, 521-529 DURANT AVENUE,

Staten Island (N 150340 ZRR)

Type: Resolution

Adopted

In control:

Status:

Committee on Land Use

On agenda: 1/19/2016

Enactment date:

Enactment #:

Title: Resolution approving the decision of the City Planning Commission on Application No. N 150340

ZRR, for an amendment of the Zoning Resolution of the City of New York, to modify Appendix A of Article X, Chapter 7, concerning the boundaries of Designated Open Space, within the Special South Richmond Development District in Community District 3, Borough of Staten Island (L.U. No. 321).

Sponsors:

David G. Greenfield, Donovan J. Richards

Indexes:

Attachments: 1. January 19, 2016 - Stated Meeting Agenda with Links to Files, 2. Committee Report, 3. Hearing

Transcript - Stated Meeting 1-19-16, 4. Minutes of the Stated Meeting - January 19, 2016

Date	Ver.	Action By	Action	Result
1/14/2016	*	Committee on Land Use	Approved by Committee	
1/19/2016	*	City Council	Approved, by Council	Pass

THE COUNCIL OF THE CITY OF NEW YORK RESOLUTION NO. 965

Resolution approving the decision of the City Planning Commission on Application No. N 150340 ZRR, for an amendment of the Zoning Resolution of the City of New York, to modify Appendix A of Article X, Chapter 7, concerning the boundaries of Designated Open Space, within the Special South Richmond Development District in Community District 3, Borough of Staten Island (L.U. No. 321).

By Council Members Greenfield and Richards

WHEREAS, the City Planning Commission filed with the Council on December 18, 2015 its decision dated December 16, 2015 (the "Decision"), pursuant to Section 201 of the New York City Charter, regarding an application submitted by BIRB Realty Inc., for an amendment of the text of the Zoning Resolution of the City of New York, to modify Appendix A of Article X, Chapter 7, concerning the boundaries of Designated Open Space along Durant Avenue and Ocean Road in the Great Kills neighborhood of Staten Island, within the Special South Richmond Development District, to facilitate development of three, two-family homes located at 521-529 Durant Avenue (Block 5120, Lot 62), (Application No. N 150340 ZRR), Community District 3, Borough of Staten Island (the "Application");

WHEREAS, the Decision is subject to review and action by the Council pursuant to Section 197-d(b)(1) of the City Charter;

WHEREAS, upon due notice, the Council held a public hearing on the Decision and Application on January 12, 2016;

File #: Res 0965-2016, Version: *

WHEREAS, the Council has considered the land use implications and other policy issues relating to the Decision and Application; and

WHEREAS, the Council has considered the relevant environmental issues, including the conditional negative declaration (CEQR No. 15DCP154R) issued on December 14, 2015, which reflects the modified application (the "Conditional Negative Declaration");

RESOLVED:

The Council finds that the action described herein will have no significant impact on the environment as set forth in the Conditional Negative Declaration.

Pursuant to Sections 197-d and 200 of the City Charter and on the basis of the Decision and Application, and based on the environmental determination and consideration described in the report, N 150340 ZRR, incorporated by reference herein, the Council approves the Decision.

The Zoning Resolution of the City of New York, effective as of December 15, 1961, and as subsequently amended, is further amended as follows:

ARTICLE X SPECIAL PURPOSE DISTRICTS

Chapter 7

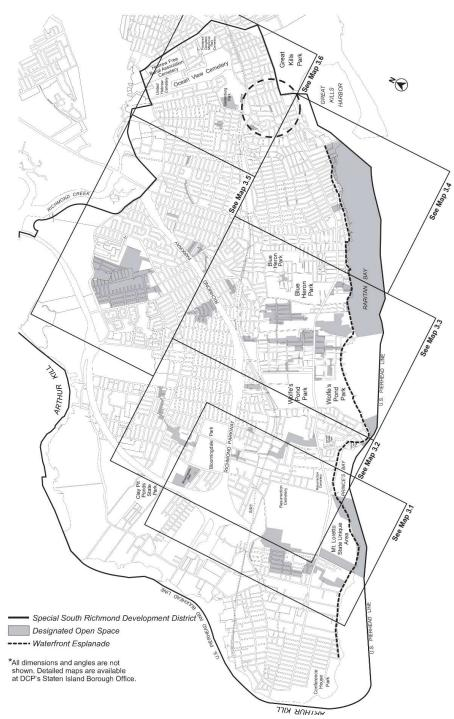
Special South Richmond Development District

* * *

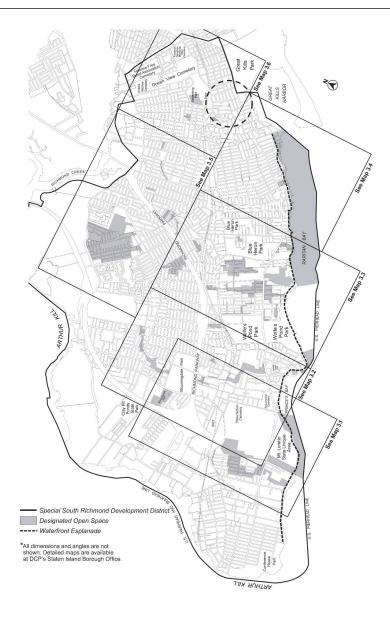
Appendix A
Special South Richmond Development District Plan

* * *

Map 3: Open Space Network [Existing]



Map 3: Open Space Network [Proposed]



Map 3.6: Open Space Network [Existing]

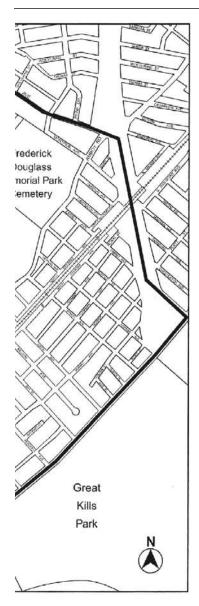
— Special South Richmond Development District

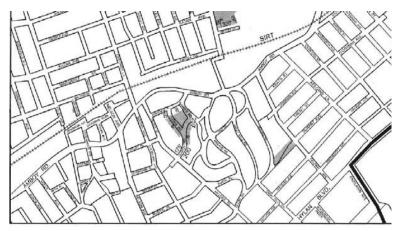
Designated Open Space

File #: Res 0965-2016, Version: *



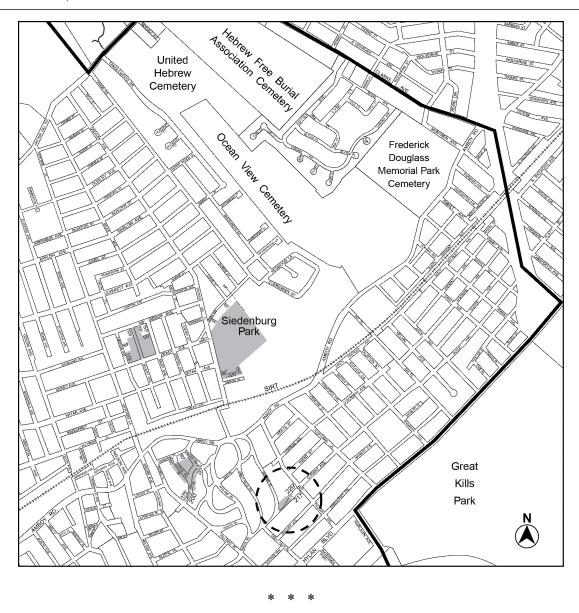
File #: Res 0965-2016, Version: *





e # : Res 0965-2016, Version: *			
Map 3.6: Open Space Network [Proposed]			
	Special South Richmond Development District		
	Designated Open Space		
	Designatea Open space		

File #: Res 0965-2016, Version: *



Adopted.

Office of the City Clerk, }
The City of New York, } ss.:

I hereby certify that the foregoing is a true copy of a Resolution passed by The Council of The City of New York on January 19, 2016, on file in this office.

City Clerk, Clerk of The Council