

# **COUNCIL OF THE CITY OF NEW YORK**

# CALENDAR OF THE LAND USE COMMITTEE FOR THE WEEK OF NOVEMBER 12, 2018 – NOVEMBER 16, 2018

RAFAEL SALAMANCA, JR., Chair, Land Use Committee

FRANCISCO P. MOYA, Chair, Subcommittee on Zoning and Franchises

ADRIENNE ADAMS, Chair, Subcommittee on Landmarks, Public Siting and Maritime Uses

**BEN KALLOS**, *Chair*, Subcommittee on Planning, Dispositions and Concessions

http://legistar.council.nyc.gov/Calendar.aspx

#### **Table of Contents**

#### Item No.

#### Subcommittee on Zoning & Franchises Public Hearing/Meeting Scheduled for 11/15/18 Commencing at 9:30 A.M.

1.	By The Glass Inc., UVA (L.U. No. 260)	2
2.	Three Decker Restaurant (L.U. No. 261)	2
3.	Citroen (L.U. No. 262)	2
4.	Fleming by Le Bilboquet (L.U. No. 263)	3
5.	Special Garment Center Text Amendment (L.U. No)	3-29
6.	1451 Franklin Avenue "Seacrest" Rezoning (L.U. Nos)	29-32
7.	Marcus Garvey Village (L.U. Nos)	32-37

#### Subcommittee on Landmarks, Public Siting & Maritime Uses Public Hearing/ Meeting Scheduled for 11/15/18 Commencing at 12:00 P.M.

8.	238 President Street House (L.U. No. 238)	38
9.	Hans Christian Memorial Kindergarten (L.U. No. 239)	38
10.	DOT Brooklyn Fleet Services (L.U. No. 256)	38
11.	550 Madison Avenue (L.U. No. 218)	39

#### Subcommittee on Planning, Dispositions & Concessions Public Hearing/ Meeting Scheduled for 11/15/18 Commencing at 2:00 P.M.

12.	Clinton URA Site 7 (L.U. No. 257)	_
13.	590 Southern Boulevard (L.U. No. 258)	_
14.	Park and Elton (L.U. No. 232)	_
15.	MEC 125th Street (L.U. No. 240)	_

The Land Use Committee meeting scheduled for 11/20/18 will commence at 11:00 A.M. in the Committee Room, City Hall

#### SUBCOMMITTEE ON ZONING AND FRANCHISES

The Subcommittee on Zoning and Franchises will hold a public hearing on the following matters in the **Committee Room, City Hall,** New York City, New York 10007, commencing at **9:30 A.M., Thursday, November 15, 2018:** 

#### L.U. NO. 260 By The Glass Inc., UVA . 8

# MANHATTAN CB - 8

Application pursuant to Section 20-226 of the Administrative Code of the City of New York concerning the petition of By the Glass, d/b/a UVA, for a renewal of a revocable consent to maintain and operate an unenclosed sidewalk café located at 1486 2<sup>nd</sup> Avenue.

#### L.U. No. 261 Three Decker Restaurant

# MANHATTAN CB - 8

Application pursuant to Section 20-225 of the Administrative Code of the City of New York concerning the petition of Three Decker Restaurant Ltd., d/b/a Three Decker Restaurant, for a renewal of a revocable consent to maintain and operate an enclosed sidewalk café located at 1746 2<sup>nd</sup> Avenue.

# L.U. NO. 262 CITROEN

# **BROOKLYN CB - 1**

Application pursuant to Section 20-226 of the Administrative Code of the City of New York concerning the petition of 931 Manhattan Café LLC d/b/a Citroen, for a new revocable consent to maintain and operate an unenclosed sidewalk café located at 931 Manhattan Avenue.

# 20195169 TCM

20195056 TCK

#### 20195059 TCM

# L.U. NO. 263 Fleming by Le Bilboquet

# MANHATTAN CB - 8

Application pursuant to Section 20-226 of the Administrative Code of the City of New York concerning the petition of 27 East Restaurant Holdings LLC d/b/a Fleming by Le Bilboquet, for a new revocable consent to maintain and operate an unenclosed sidewalk café located at 27 E 62<sup>nd</sup> Street.

# L.U. No. \_\_\_\_

# SPECIAL GARMENT CENTER TEXT AMENDMENT MANHATTAN CBs - 4 and 5 N 180373 ZRM

Application submitted by New York City Department of City Planning and New York City Economic Development Corporation, pursuant to Section 201 of the New York City Charter, for an amendment of the Zoning Resolution of the City of New York, modifying Article XII, Chapter 1 (Special Garment Center District) and related Sections.

Matter <u>underlined</u> is new, to be added; Matter <del>struck out</del> is to be deleted; Matter within # # is defined in Section 12-10; \* \* \* indicates where unchanged text appears in the Zoning Resolution.

#### **ARTICLE IX SPECIAL PURPOSE DISTRICTS Chapter 3 Special Hudson Yards District**

\* \* \*

93-01 Definitions

#### Hudson Yards Redevelopment Area

The "Hudson Yards Redevelopment Area" shall be the areas within the #Special Hudson Yards District#, Area P-2 Subdistrict A-2 of the #Special Garment Center District#, the 42nd Street Perimeter Area of the #Special Clinton District#, and the area bounded by the center line of Eleventh Avenue, the northern #street line# of West 43rd Street, the westerly prolongation of the northern #street line# of West 43rd Street to the U.S. Pierhead Line, the  $_{4}$ U.S. Pierhead Line, the westerly

20195103 TCM

prolongation of the southern #street line# of West 29th Street to the U.S. Pierhead Line, and the southern #street line# of West 29th Street. However, the area bounded by the westerly side of Eleventh Avenue, the southerly side of West 43rd Street, the westerly side of Twelfth Avenue and the northerly side of West 33rd Street shall not be included in the #Hudson Yards Redevelopment Area#, except for any portion of such #blocks# containing a transit easement for subway-related use. Furthermore, the #Hudson Yards Redevelopment Area# shall not include any underground connections from a subway station to any #use# located on such excluded #blocks# or between any such #uses#.

#### \* \* \*

#### 93-23

#### **Modifications of Inclusionary Housing Program**

Subdistrict C (34th Street Corridor) and Subareas D1 and D2 of Subdistrict D (Hell's Kitchen) of the #Special Hudson Yards District# and Area P-2 Subdistrict A-2 of the #Special Garment Center District#, shall be #Inclusionary Housing designated areas#, pursuant to Section 12-10

(DEFINITIONS) for the purpose of making the Inclusionary Housing Program regulations of Sections 23-154 (Inclusionary Housing) and 23-90 (INCLUSIONARY HOUSING), inclusive, applicable as modified within the Special Districts. The underlying provisions of Sections 23-154 and 23-90 shall only be applicable in Subdistrict F as modified by Section 93-233 (Floor area increase for affordable housing in Subdistrict F).

\* \* \*

#### 93-232 Floor area increase in Subdistricts B, C, D and E, and Preservation Area P-2 Special Garment Center District Subdistrict A-2

Within Subdistricts B, C, D and E, and Preservation Area P-2 Subdistrict A-2 of the <u>#Special Garment Center District#</u>, the provisions of Section 23-154 (Inclusionary Housing) shall not apply. In lieu thereof, the #floor area# compensation provisions of this Section shall apply. In accordance with the provisions set forth in Section 93-22 (Floor Area Regulations in Subdistricts B, C, D, E and F) or 121-31 (Maximum Permitted Floor Area), the maximum permitted #residential floor area ratio# on a #zoning lot# with #developments# or #enlargements# that provide #affordable housing# pursuant to the Inclusionary Housing Program may be increased, as follows:

# 93-31 District Improvement Fund Bonus

In Area P-2 Subdistrict A-2 of the #Special Garment Center District# and in the #Special Hudson

Yards District#, except in Subdistrict F, the Chairperson of the City Planning Commission shall allow, by certification, the applicable basic maximum #floor area ratio# to be increased up to the maximum amount specified in Sections 93-21, 93-22 or 121-31, as applicable, provided that instruments in a form acceptable to the City are executed and recorded and that, thereafter, a contribution has been deposited in the #Hudson Yards District Improvement Fund#. The execution and recording of such instruments and the payment of such non-refundable contribution shall be a precondition to the filing for or issuing of any building permit allowing more than the basic maximum #floor area# for such #development# or #enlargement#.

#### 93-80 OFF-STREET PARKING REGULATIONS

\* \* \*

#### 93-81 Definitions

Hudson Yards parking regulations applicability area

The "Hudson Yards parking regulations applicability area" is comprised of Subdistricts A, B, C, D and E of the #Special Hudson Yards District#, the 42nd Street Perimeter Area of the #Special Clinton District# and Area P 2 Subdistrict A-2 of the #Special Garment Center District#.

\* \* \*

#### 93-90 HARASSMENT

(a) Definitions

#### (1) Anti-harassment area

"Anti-harassment area" shall mean the #Special Hudson Yards District# and Area P-2 Subdistrict A-2 of the #Special Garment Center District#.

\* \* \*

#### 93-91 Demolition

The Department of Buildings shall not issue a permit for the demolition of a #multiple dwelling#, as defined in Section 93-90 (HARASSMENT), paragraph (a)(14), located within Subareas D4 or D5 in

the Hell's Kitchen Subdistrict D or within Preservation Area P-2 Subdistrict A-2 of the #Special Garment Center District#, or an alteration permit for the partial demolition of a #multiple dwelling# located within

Subareas D4 and D5 or within Preservation Area P-2 Subdistrict A-2 of the #Special Garment Center District#, where such partial demolition would decrease the amount of #residential floor area# in such #multiple dwelling# by 20 percent or more, unless:

\* \* \*

#### **ARTICLE XII SPECIAL PURPOSE DISTRICTS**

#### **Chapter 1 Special Garment Center District**

#### 121-00 GENERAL PURPOSES

The "Special Garment Center District" established in this Resolution is designed to promote and protect public health, safety, and general welfare. These general goals include, among others, the following specific purposes, to:

- (a) retain adequate wage and job-producing industries within the Garment Center;
- (b) to preserve provide an opportunity for apparel production and showroom space in designated areas of the Garment Center;

(c) to limit conversion of manufacturing space to office use in designated areas of the Garment Center;

to preserve a variety of types of space for a diversity of businesses that service the Garment Center and the City;

- (d) to recognize the unique character of the western edge of the Special District as integral to the adjacent Special Hudson Yards District;
- (e) to establish an appropriate <u>urban scale and</u> visual character for wide streets within the Garment Center; and
- (f) to promote the most desirable use of land within the district, to conserve the value of land and buildings, and thereby protect the City's tax revenues.

#### **121-01 General Provisions**

In harmony with the general purposes of the #Special Garment Center District# the signage requirements of this Chapter shall apply to any #development#, #enlargement#, alteration, #extension#, #conversion# or change of #use#. The #use# regulations of this Chapter shall apply to any #conversion#, change of #use# and #extension#. Special #bulk# regulations apply within Preservation Area P 2. Except as modified by the express provisions of this Chapter, the regulations of the underlying districts remain in effect.

The provisions of this Chapter shall apply within the #Special Garment Center District#. The regulations of all other Chapters of this Resolution are applicable, except as superseded, supplemented or modified by the provisions of this Chapter. In the event of a conflict between the provisions of this Chapter and other regulations of this Resolution, the provisions of this Chapter shall control.

#### 121-02 District Plan (Appendix A)

The District Plan (Appendix A) for the #Special Garment Center District# shows Preservation Areas, indicated by "P 1" and "P 2." Appendix A is hereby incorporated as an integral part of the<sub>8</sub>provisions of this Chapter. <u>The regulations of this Chapter are designed to implement the #Special Garment</u> <u>Center District# Plan. The District Plan includes the following map:</u>

Special Garment Center District and Subdistricts

The map is located in Appendix A of this Chapter and is hereby incorporated and made an integral part of this Resolution. It is incorporated for the purpose of specifying locations where special regulations and requirements set forth in the text of this Chapter apply.

#### **<u>121-03</u>** Subdistricts

In order to carry out the purposes and provisions of this Chapter, two Subdistricts are established within the #Special Garment Center District#: Subdistrict A-1 and Subdistrict A-2. The location of the Subdistricts are shown on the map (Special Garment Center District and Subdistricts) in Appendix A of this Chapter.

# 121-10 PRESERVATION AREA SPECIAL USE REGULATIONS

The #use# regulations of the applicable underlying district shall apply except as set forth in this Section.

#### 121-11

#### **Special Use Regulations <u>Transient hotels</u>**

(a) In Preservation Area P-1, permitted uses are listed in Use Groups A and B, as set forth in Sections 121–111 and 121–112. In addition, a change of #use# to a Use Group 6B #use# is permitted, subject to the #floor area# preservation requirements of Section 121–113 (Floor area preservation).

(b) In Preservation Area P 2, for #buildings# with less than 70,000 square feet of #floor area# on January 19, 2005, the underlying #use# regulations shall apply, except that the provisions of Sections 15 20 through 15 215, inclusive, shall not apply. In lieu thereof, the provisions of Section 15 10 through 15–13, inclusive, shall apply to the #conversion# to #dwelling units# of #non-residential buildings#.

(c) In Preservation Area P-2, for #buildings# with 70,000 square feet or more of #floor area# existing on January 19, 2005, permitted #uses# are listed in Use Groups A and B, as set forth in Sections 121–111 and 121–112. In addition, a change to any #use# permitted by the underlying #use# regulations is permitted subject to the #floor area# preservation requirements of Section 121–113. For portions of such #buildings converted# to #dwelling units#, the provisions of Sections 15–20 through 15–215, inclusive, shall not apply. In lieu thereof, the provisions of Section 15-10 through 15-13, inclusive, shall apply to such #conversions#. Such #floor area# preservation requirements may be waived by authorization of the City Planning Commission pursuant to Section 121–13.

(d) In Preservation Area P 2, any #development# or #enlargement# that includes Use Group 6B offices #developed# or #enlarged# after January 19, 2005, shall be permitted only pursuant to Section 93-13 (Special Office Use Regulations).

In the #Special Garment Center District#, #transient hotels#, as listed in Section 32-14 (Use Group 5), and #motels#, #tourist cabins# or #boatels#, as listed in Section 32-16 (Use Group 7A), shall be permitted only by special permit of the City Planning Commission pursuant to Section 121-70 (Special Permit for Transient Hotels).

However, a special permit shall not be required for a #transient hotel# operated for a public purpose by the City or State of New York, or operated by a non-governmental entity pursuant to an active contract or other written agreement with an agency of the City or State specifying a public purpose.

Any #transient hotel# existing prior to [date of adoption] within the #Special Garment Center#, shall be considered a conforming #use#. Any #enlargement# or #extension# of such existing conforming #use# shall not require a special permit. In the event a casualty damages or destroys a #building# within the #Special Garment Center District# that was used as a #transient hotel# as of [date of adoption], such #building# may be reconstructed and continue as a #transient hotel# without obtaining a special permit, provided the #floor area# of such reconstructed #building# does not exceed the #floor area# permitted pursuant to the

provisions of Section 121-31 (Maximum Permitted Floor Area Within Subdistrict A-1) or Section 121-41 (Maximum Permitted Floor Area Within Subdistrict A-2), as applicable.

#### 121-111 Use Group A

Changes of #use# to Use Group A #uses# are exempt from the #floor area# preservation requirements of Section 121–113. In Preservation Area P 1, in the case of a change of #use# of #floor area# to a Use Group 6B #use#, Use Group A #uses# may not be used to satisfy the preservation requirement. In Preservation Area P-2, in the case of a change of #use# of #floor area# to any #use# permitted by the underlying #use# regulations, Use Group A #uses# may not be used to satisfy the preservation Area# to any #use# may not be used to satisfy the preservation area# to any #use# permitted by the underlying #use# regulations, Use Group A #uses# may not be used to satisfy the preservation Area# to any #use# permitted by the underlying #use# regulations, Use Group A #uses# may not be used to satisfy the preservation Area# to any #use# permitted by the underlying #use# regulations, Use Group A #uses# may not be used to satisfy the preservation area# to any #use# permitted by the preservation area# to any #use# permitted by the underlying #use# regulations, Use Group A #uses# may not be used to satisfy the preservation area# to any #use# permitted by the preservation requirement.

In Use Group 6A:

All #uses#

In Use Group 6C:

All #uses# except loan offices, telegraph offices and travel bureaus

In Use Group 6D:

All #uses#

In Use Group 9A:

Blueprinting or photostatting establishments

Musical instrument repair shops

Printing establishments, limited to 2,500 square feet of #floor area# per establishment for production

Typewriter or other small business machine sales, rentals or repairs

In Use Group 12B:

All #uses# Additional #uses#:

#Accessory uses#

Automobile rental establishments

#Public parking lots# and #public parking garages#, pursuant to the provisions of Article I, Chapter 3 (Comprehensive Off Street Parking and Loading Regulations in the Manhattan Core)

Wholesale establishments, with a minimum of 15 percent of #accessory# storage

Wholesale showrooms

#### 121-112 Use Group B

Changes of #use# to Use Group B #uses# are exempt from the #floor area# preservation requirements of Section 121-113. In Preservation Area P-1, in the case of a change of #use# of #floor area# to a Use Group 6B #use#, only Use Group B #uses# may be used to satisfy the #floor area# preservation requirements. In Preservation Area P 2, in the case of a change of #use# of #floor area# to any #use# permitted by the underlying #use# regulations, only Use Group B #uses#, and #uses# in Use Group 6A and 6C may be used to satisfy the preservation requirement.

In Use Group 11A:

Art needlework, hand weaving or tapestries

Books, hand binding or tooling

Ceramic products, custom manufacturing

Clothing, custom manufacturing or altering for retail

#### Hair products, custom manufacturing

Jewelry manufacturing from precious metals

In Use Group 16A:

Household or office equipment or machinery repair shops, such as refrigerators, washing machines, stoves, deep freezers or air conditioning units

Tool, die, or pattern making establishments or similar small machine shops

In Use Group 16D:

Packing or crating establishments

Trucking terminals or motor freight stations, limited to 20,000 square feet of #lot area# per establishment

Warehouses In Use Group 17B:

All #uses#

Additional #Uses#:

#Accessory uses#

#### **121-113 Floor area preservation**

In Preservation Area P 1, the change of #use# of #floor area# to Use Group 6B #use# after March 26, 1987, and, in Preservation Area P-2, for #buildings# with 70,000 square feet or more of #floor area# existing on January 19, 2005, the change of #use# of #floor area# to any #use# permitted by the underlying #use# regulations is permitted only by certification of the Chairperson of the City Planning Commission that #floor area# has been preserved subject to the provisions of Section 121 115 (Certification and other requirements of preservation and conversion) for #uses# specified in Section 121 112 (Use Group B).

The amount of #floor area# to be preserved shall be equal to the amount of #floor area# changed to a Use Group 6B #use# or any #use# permitted by the underlying #use# regulations, as applicable. Such #floor area# may be preserved in the same #building# or in any other comparable #building# in Preservation Areas P 1 or P 2, subject to the provisions of Section 121 114 (Comparability).

#Floor area# may not be preserved on portions of floors. If the #floor area# to be preserved includes a fraction of a floor, the next highest number of full floors must be preserved for a permitted #use# in Use Group B. At the time of such change of #use#, #floor area# to be preserved must either be vacant or occupied by a #use# in Use Group B.

#### **121-114 Comparability**

Where the #floor area# to be preserved is not located within the same #building# where the #use# will be changed, such #floor area# must be comparable to #floor area# in the #building# where the #use# will be changed. Comparability, shown by an affidavit from a professional engineer or a registered architect, licensed under the laws of the State of New York, shall exist where the #floor area# to be preserved meets the following criteria:

(a) Elevators: Load and number (1) Load

#use#

Each elevator shall have a minimum load of 2,000 pounds. The total load of all elevators servicing the #floor area# to be preserved shall be in accordance with the following ratio:

Total load	is greater than or	Total load
	equal to 90% of	
Gross #floor area# of		Gross #floor area# of
#building# to be preserved	E	#building# that will be
		occupied by the change of

14

#### (2) Number

There shall be a minimum of two elevators. The number of elevators servicing the #floor area# to be preserved shall be in accordance with the following ratio:

Number of elevators

is greater than or equal to 90% of Number of elevators

Gross #floor area# of

Gross #floor area# of #building# that will be

#building# to be preserved

occupied by the change of

#use#

Notwithstanding the above, where there is only one elevator servicing the #floor area# to be occupied by the change of #use#, there may be one elevator servicing the #floor area# to be preserved if the following exist:

- (i) the #floor area# to be serviced by the elevator in the #building# to be preserved does not exceed the #floor area# serviced by the elevator in the #building# to be occupied by the change of #use# by more than 10 percent; and
- (ii) the ratio of the volume of the elevator servicing the #floor area# to be preserved to the #floor area# to be preserved is at least 90 percent of the ratio of the volume of the elevator servicing the #floor area# to be occupied by the change of #use# to the #floor area# to be occupied by the change of #use#. If the number of elevators required pursuant to the above ratio includes a fraction of an elevator, this fraction shall be rounded to the nearest whole number.

(b) Floor load

The floors shall have a minimum live load capacity of 100 pounds per square foot (100 psf).

#### (c) Size of floors

The #floor area# shall be located on floors of not less than 3,000 square feet or 50 percent of the size of the floors in the #building# to be occupied by the change of #use#, whichever is greater. #Floor area# may not be preserved on portions of floors.

#### (d) Loading facilities

The loading facilities shall be at least equal in number to those in the #building# to be occupied by the change of #use#. In addition, if such #building# has an off-street loading dock, the #building# containing the #floor area# to be preserved must have such off street loading facilities.

#### (e) Column spacing

There shall be a minimum distance between columns of 16 feet, measured on center. In addition, the average distance between columns shall not be less than 90 percent of the average distance between columns in the #building# to be occupied by the change of #use#.

#### (f) Height of #stories#

The #stories# shall have an average minimum height of ten feet. 121-115 Certification and other requirements of preservation and conversion

(a) Prior to the issuance of an alteration permit for the change of #use# of #floor area# to Use Group 6B #use# in Preservation Area P-1, or the change of #use# of #floor area# to any #use# permitted by the underlying #use# regulations in Preservation Area P 2, the Chairperson of the City Planning Commission shall certify compliance with the requirements of Section 121-113 (Floor area preservation), upon proof of a legal commitment to preserve and maintain the required #floor area# for a permitted #use# in Use Group B. Such legal commitment shall be executed by all parties having any interest in the #floor area# to be preserved as shown by a certificate issued by a title insurance company licensed to do business in the State of New York showing all such parties in interest.

A "party in interest" in the tract of land shall include only (W) the fee owner thereof, (X) the holder of any enforceable recorded interest superior to that of the fee owner and which could result in such holder obtaining possession of all or substantially all of such tract of land, (Y) the holder of any  $\frac{16}{16}$  enforceable recorded interest in all or

substantially all of such tract of land which would be adversely affected by the preservation as required herein, and (Z) the holder of any unrecorded interest in all or substantially all of such tract of land which would be superior to and adversely affected by the preservation required herein and which would be disclosed by a physical inspection of the tract of land.

A copy of the legal commitment required herein shall be recorded in the Conveyances Section of the Office of the City Register of New York County upon certification.

(b) The amount of #floor area# required to be preserved in any #building# pursuant to Section 121-113 shall not be reduced by the existence of a previously issued legal commitment for preservation on a portion of the #floor area# in the #building#.

(c) If any #floor area# to be preserved for a #use# in Use Group B pursuant to Section 121113 is damaged, destroyed or becomes unusable, it shall be repaired or reconstructed only in accordance with the conditions and restrictions set forth in the certification granted by the City Planning Commission and the legal commitment constituting part of such certification. Failure to comply with any other conditions and restrictions or failure to rebuild such preserved #floor area# set forth above shall constitute a violation of the certification and may constitute a basis for denial or revocation of the building permit or certificate of occupancy issued for the #building# containing preserved #floor area#.

#### 121-12

#### **Conditions for Application of Preservation Area Regulations to Entire Zoning** Lot C6-4M **Districts in Subdistrict A-2**

For the purposes of this Chapter, the provisions of Article VII, Chapter 7 (Special Provisions for Zoning Lots Divided by District Boundaries) are hereby made inapplicable. In lieu thereof, #zoning lots# existing on March 26, 1987, divided by the boundary of the Preservation Area as shown in Appendix A shall be subject to the #use# regulations applicable to the district in which more than 50 percent of the #lot area# is located. However, #zoning lots# fronting on a #wide street# shall not be subject to the preservation requirements of this Chapter.

In the C6-4M District located within Subdistrict A-2, for #buildings# existing on January 19, 2005, the #use# regulations of the underlying district shall be modified as follows:

(a) for #buildings# with less than 70,000 square feet of #floor area#, the provisions of Section
15-20 (REGULATIONS GOVERNING RESIDENTIAL CONVERSIONS WITHIN EXISTING BUILDINGS IN C6-2M, C6-4M, M1-5M AND M1-6M DISTRICTS), inclusive, shall not apply to the #conversion# of non-#residential floor area# to #residences#. In lieu thereof, Section 15-10 (REGULATIONS GOVERNING RESIDENTIAL CONVERSIONS WITHIN EXISTING BUILDINGS IN RESIDENTIAL CONVERSIONS WITHIN EXISTING BUILDINGS IN RESIDENCE AND COMMERCIAL DISTRICTS, EXCEPT C6-2M AND C6-4M DISTRICTS), inclusive, shall apply; and

(b) for #buildings# with 70,000 square feet or more of #floor area#, the #conversion# of non#residential floor area# to #residences#, or to college or school student dormitories and fraternity or sorority student houses shall not be permitted.

(c) the following #uses# and #uses accessory# to such #uses# shall be allowed:

(1) From Use Group 16A:

Household or office equipment or machinery repair shops, such as refrigerators, washing machines, stoves, deep freezers or air conditioning units

Tool, die or pattern making establishments or similar small machine shops

(2) From Use Group 16D:

#### Packing or crating establishments

Trucking terminals or motor freight stations, limited to 20,000 square feet of #lot area# per establishment

#### Warehouses

#### Wholesale establishments, with no limitation on #accessory# storage

(3) From Use Group 17B:

All #uses#

#### 121-13 <u>Authorization for Waiver of Floor Area Preservation Requirements M1-6</u> <u>District in Subdistrict</u> <u>A-1</u>

In Preservation Area P 2, for #buildings# with 70,000 square feet or more of #floor area# existing on January 19, 2005, the City Planning Commission may authorize the #conversion# or change of #use# of #floor area# to any #use# permitted by the underlying #use# regulations without complying with the #floor area# preservation requirements set forth in Section 121–113, provided the Commission finds that:

(a) the #floor area# to be occupied by the change of #use# has not been occupied by any #manufacturing#, wholesale or showroom #use# for a period of at least three years prior to the date that a complete application has been filed with the Department of City Planning;

(b) the #conversion# or change of #use# will not harm the commercial and manufacturing sectors of the City's economy;

(c) the #conversion# or change of #use# will not harm the commercial and manufacturing character of the surrounding area;

(d) the process of #conversion# or a change of #use# will not unduly burden #commercial# and #manufacturing uses# in the #building#; and

(e) the neighborhood in which the #conversion# or change of #use# is taking

place will not be excessively burdened by increased #residential# activity.

In the M1-6 District located within Subdistrict A-1, #uses# listed in Use Group 18 shall not be permitted.

#### 121-20 SIGN REGULATIONS

The following provisions apply on #wide streets# within the #Special Garment Center District#:

(a) no #sign# shall project across the #street line# of a #wide street# more than 18 inches for double or multifaceted #signs# or 12 inches for other #signs#;

(b) no canopies, marquees, or awnings shall be permitted on the exterior of any #building# with the exception of theaters or hotels;

(c) where a permit is issued by the Department of Highways for the temporary display of banners/pennants across a #street# (or sidewalk) such banners/pennants shall be removed after 30 days of the issuance of the permit; and

(d) no banners or pennants shall be permanently displayed from the exterior of any #building# unless the design of such banners or pennants has been approved by the Mayor's Fashion Industry Advisory Council.

For the purpose of this Section, any #signs# including canopies, marquees, awnings, banners or pennants which do not conform to the above regulations may be continued for one year after March 26, 1987, provided that after expiration of that period such #non-conforming signs#, including canopies, marquees, awnings, banners or pennants shall terminate.

In the #Special Garment Center District#, all #signs# shall be subject to the regulations applicable in C6-4 Districts, as set forth in Section 32-60 (SIGN REGULATIONS). However, in Subdistrict A-2, #flashing signs# shall not be permitted.

#### SPECIAL BULK REGULATIONS WITHIN PRESERVATION AREA P-2 WITHIN SUBDISTRICT A-1

The following special #bulk# regulations shall apply within Preservation Area P 2 Subdistrict A1, as shown on the map in Appendix A of this Chapter.

#### 121-31 Maximum Permitted Floor Area Within Subdistrict A-1

The basic maximum #floor area ratio# of a #zoning lot# containing #non-residential buildings# shall be 10.0 and may be increased to a maximum #floor area ratio# of 12.0 only pursuant to Section 93 31 (District Improvement Fund Bonus). Such #zoning lot# may also contain #residences# within #buildings# existing on January 19, 2005, provided that such #buildings# are not #enlarged# after such date. For #zoning lots# containing #residences# within a #building# that is #developed# or #enlarged# on or after January 19, 2005, the basic maximum #floor area ratio# shall be 6.5. The #floor area ratio# of any such #zoning lot# may be increased from 6.5, pursuant to Section 93 31, and pursuant to Section 23 90 (INCLUSIONARY HOUSING), as modified by Section 93 -23, provided that for every five square feet of #floor area# increase pursuant to Section 93 -31, there is a #floor area# increase of six square feet pursuant to Section 23 90, as modified by Section 93 -23, inclusive. The maximum #residential floor area ratio# shall be 12.0.

For the #conversion# to #dwelling units# of #non-residential buildings#, or portions thereof, where the total #floor area# on the #zoning lot# to be #converted# to #residential use# exceeds a #floor area ratio# of 12.0, such excess #floor area# shall be permitted only pursuant to Section 93-31.

The basic maximum #floor area ratio# of a #zoning lot# shall be as specified for the underlying district in Section 43-12 (Maximum Floor Area Ratio) and may be increased only pursuant to Section 43-13 (Floor Area Bonus for Public Plazas). No #public plaza#, or any part thereof, shall be permitted on or within 100 feet of a #wide street#. The provisions of Section 43-14 (Floor Area Bonus for Arcades) shall not apply.

#### 121-32 Height of Street Walls and Maximum Building Height <u>Within</u> <u>Subdistrict A-1</u>

In Subdistrict A-1, the underlying height and setback regulations set forth in Sections 43-43 (Maximum Height of Front Wall and Required Front Setbacks) and 43-44 (Alternate Front Setbacks) shall not apply. In lieu thereof, the following provisions shall apply:

(a) Height of #street walls# #Street wall# location

The #street wall# of any #building# shall be located on the #street line# and extend along the entire #street# frontage of the #zoning lot# not occupied by existing #buildings# to remain. Such #street wall# shall rise without setback to a minimum base height of 80 feet and a maximum base height of 90 feet. However, if the height of an adjacent #street wall# fronting on the same #street line# is higher than 90 feet before setback, the #street wall# of the new or #enlarged building# may rise without setback to the height of such adjacent #street wall#, up to a maximum height of 120 feet.

For #zoning lots#, or portions thereof, with #street# frontage of 25 feet or less and existing on June 29, 2010, a minimum base height lower than 80 feet shall be permitted along such #street# frontage in accordance with the following provisions:

- (1) where the height of an adjacent #street wall# fronting on the same #street line# is at least 60 feet and less than 80 feet, the #street wall# of the new or #enlarged building# may rise without setback to the height of such adjacent #street wall#; or
- (2) where the height of an adjacent #street wall# fronting on the same #street line# is less than 60 feet, the #street wall# of the new or #enlarged building# may rise without setback to a minimum #street wall# height of 60 feet.

The #street wall# of any #building# may rise to a height less than the minimum base height required pursuant to this paragraph, (a), provided that no #building# on the #zoning\_lot# exceeds such height, except where such #building# is located on a #zoning\_lot# with multiple #buildings#, one or more of which is #developed#, #enlarged# or altered after February 2, 2011, to a height exceeding the minimum base height required pursuant to this paragraph, (a). The #street wall# of any #building# shall be located on the #street line# and extend along the entire #street# frontage of the #zoning lot# up to at least the maximum base height specified in paragraph (b) of this Section. On the ground floor, recesses shall be permitted where required to provide access to the #building#, provided such recesses do not exceed three feet in depth as measured from the #street line#. In addition, the #street wall# location provision of this paragraph shall not apply along such #street line# occupied by a #public plaza# as set forth in Section 37-70 (PUBLIC PLAZAS).

(b) Maximum #building# height Base height

Above a height of 90 feet or the height of the adjacent #street wall# if higher than 90 feet, no portion of a #building or other structure# shall penetrate a #sky exposure plane# that begins at a height of 90 feet above the #street line#, or the height of the adjacent #street wall# if higher than 90 feet, and rises over the #zoning lot# at a slope of four feet of vertical distance for each foot of horizontal distance to a maximum height limit of 250 feet, except as provided below:

- (1) any portion of the #building or other structure developed# or #enlarged# pursuant to the tower regulations of Sections 33-45 (Tower Regulations) or 35-64 (Special Tower Regulations for Mixed Buildings), as applicable, may penetrate the #sky exposure plane#, provided no portion of such #building or other structure# exceeds the height limit of 250 feet; and
- (2) permitted obstructions, as listed in Section 33-42, may penetrate the #sky exposure plane# and the height limit of 250 feet. In addition, a dormer, as listed in paragraph (c)(1) of Section 23-621, may penetrate the #sky exposure plane#.

On a #zoning lot# with frontage of at least 200 feet along at least one #street#, up to 20 percent of the #aggregate width of the street wall# facing such #street#, for a maximum width of 50 feet, may be recessed to a maximum depth of 15 feet from the #street line#, provided the recessed area is located a minimum of 20 feet from an adjacent #building# and that a minimum of 60 percent of such area is planted with any combination of grass, ground cover, shrubs, trees or other living plant material in the ground or in planters permanently affixed to the ground.

#### (1) Along #wide streets#

On #wide streets#, and on #narrow streets# within 50 feet of their intersection with a #wide street#, the #street wall# of a #building# shall rise without setback to a minimum base height of 125 feet and may rise to a maximum base height of 155 feet.

However, where the height of an existing adjacent #street wall# fronting on the same #street line# rises to a height exceeding 155 feet before setback, the maximum base height may be increased to the height of such existing adjacent #street wall# but shall not exceed a base height of 205 feet. In addition, where existing adjacent #street walls# on both sides of the #building# rise to a height exceeding 155 feet before setback, the maximum base height of such #building# may be increased to the higher of the two existing adjacent #street walls#, except in no instance shall the base height of such #building# exceed 205 feet.

(2) Along #narrow streets#

On #narrow streets#, beyond 50 feet of their intersection with a #wide street#, the #street wall# of a #building# shall rise without setback to a minimum base height of 85 feet and may rise to a maximum base height of 135 feet.

As an alternative, the minimum and maximum base heights applicable to a #wide street# may be applied along a #narrow street# beyond 50 feet of a #wide street#, up to a maximum of 100 feet from such #wide street#.

(c) <u>Required setbacks</u>

#### (1) <u>Along #wide streets#</u>

For #buildings#, or portions thereof, located on #wide streets# and on #narrow streets# within 100 feet of a #wide street#, the portion of such #building# above the applicable maximum base height set forth in paragraph (b)(1) of this Section, shall be set back from the #street wall# of the #building# at least 10 feet along a #wide street# and at least 15 feet along a #narrow street#, except such dimensions may include the depth of any permitted recesses in the #street wall#. Above such required setback, any portion of a #building# on the #zoning lot# shall be considered a "tower."

#### (2) <u>Along #narrow streets#</u>

For #buildings#, or portions thereof, located on #narrow streets# beyond 100 feet of a #wide street#, the portion of such #building# above the applicable maximum base height set forth in paragraph (b)(2) of this Section shall be set back from the #street wall# of the #building# at least 15 feet along a #narrow street#, except such dimensions may include the depth of any permitted recesses in the #street wall#. Above such required setback, any portion of a #building# on the #zoning lot# shall be considered a "tower."

#### (d) <u>Tower Regulations</u>

Each #story# of a tower above the required setback shall not exceed a maximum #lot coverage# of 40 percent of the #lot area# of a #zoning lot# or, for #zoning lots# of less than 20,000 square feet, the percent set forth in Section 43-451 (Towers on small lots).

(e) <u>Maximum #building# height</u> <u>No height limit shall apply to towers.</u>

#### <u>121-40</u> SPECIAL BULK REGULATIONS WITHIN SUBDISTRICT A-2

The following special #bulk# regulations shall apply within Subdistrict A-2, as shown on the map in Appendix A of this Chapter.

# **121-31** <u>121-41</u> Maximum Permitted Floor Area <u>Within Subdistrict A-2</u>

The basic maximum #floor area ratio# of a #zoning lot# containing #non-residential buildings# shall be 10.0 and may be increased to a maximum #floor area ratio# of 12.0 only pursuant to Section 93-31 (District Improvement Fund Bonus). Such #zoning lot# may also contain #residences# within #buildings# existing on January 19, 2005, provided that such #buildings# are not #enlarged# after such date. For #zoning lots# containing #residences# within a #building# that is #developed# or #enlarged# on or after January 19, 2005, the basic maximum #floor area ratio# shall be 6.5. The #floor area ratio# of any such #zoning lot# may be increased from 6.5,

pursuant to Section 93-31, and pursuant to Section 23-90 (INCLUSIONARY HOUSING), as modified by Section 93-23 (Modifications of Inclusionary Housing Program), provided that for every five square feet of #floor area# increase pursuant to Section 93-31, there is a #floor area# increase of six square feet pursuant to Section 23-90, as modified by Section 93-23, inclusive. The maximum #residential floor area ratio# shall be 12.0.

For the #conversion# to #dwelling units# of #non-residential buildings#, or portions thereof, where the total #floor area# on the #zoning lot# to be #converted# to #residential use# exceeds a #floor area ratio# of 12.0, such excess #floor area# shall be permitted only pursuant to Section 93-31.

# <del>121-32</del>-121-42 Height of Street Walls and Maximum Building Height Within Subdistrict A-2

Height of #street walls# (a)

The #street wall# of any #building# shall be located on the #street line# and extend along the entire #street# frontage of the #zoning lot# not occupied by existing #buildings# to remain. Such #street wall# shall rise without setback to a minimum base height of 80 feet and a maximum base height of 90 feet before setback. However, if the height of an adjacent #street wall# fronting on the same #street line# is higher than 90 feet before setback, the #street wall# of the new or #enlarged building# may rise without setback to the height of such adjacent #street wall#, up to a maximum height of 120 feet.

For #zoning lots#, or portions thereof, with #street# frontage of 25 feet or less and existing on June 29, 2010, a minimum base height lower than 80 feet shall be permitted along such #street# frontage in accordance with the following provisions:

- where the height of an adjacent #street wall# fronting on the same (1)#street line# is at least 60 feet and less than 80 feet, the #street wall# of the new or #enlarged building# may rise without setback to the height of such adjacent #street wall#; or
- where the height of an adjacent #street wall# fronting on the same (2)#street line# is less than 26 60 feet, the #street

wall# of the new or #enlarged building# may rise without setback to a minimum #street wall# height of 60 feet.

The #street wall# of any #building# may rise to a height less than the minimum base height required pursuant to this paragraph (a), provided that no #building# on the #zoning lot# exceeds such height, except where such #building# is located on a #zoning lot# with multiple #buildings#, one or more of which is #developed#, #enlarged# or altered after February 2, 2011, to a height exceeding the minimum base height required pursuant to this paragraph (a).

(b) Maximum #building# height

Above a height of 90 feet or the height of the adjacent #street wall# if higher than 90 feet, no portion of a #building or other structure# shall penetrate a #sky exposure plane# that begins at a height of 90 feet above the #street line#, or the height of the adjacent #street wall# if higher than 90 feet, and rises over the #zoning lot# at a slope of four feet of vertical distance for each foot of horizontal distance to a maximum height limit of 250 feet, except as provided below:

- any portion of the #building or other structure developed# or #enlarged# pursuant to the tower regulations of Sections 33-45 (Tower Regulations) or 35-64 (Special Tower Regulations for Mixed Buildings), as applicable, may penetrate the #sky exposure plane#, provided no portion of such #building or other structure# exceeds the height limit of 250 feet; and
- permitted obstructions, as listed in Section 33-42, may penetrate the #sky exposure plane# and the height limit of 250 feet. In addition, a dormer, as listed in paragraph (c)(1) of Section 23-621 (Permitted obstructions in certain districts), may penetrate the #sky exposure plane#.

On a #zoning lot# with frontage of at least 200 feet along at least one #street#, up to 20 percent of the #aggregate width of the street wall# facing such #street#, for a maximum width of 50 feet, may be recessed to a maximum depth of 15 feet from the #street line#, provided the recessed area is located a minimum of 20 feet from an adjacent #building# and that a minimum of 60 percent of such area is planted with any combination of grass, ground cover,<sub>27</sub>shrubs, trees or other living plant

material in the ground or in planters permanently affixed to the ground.

# 121-40-121-50 PARKING PROVISIONS FOR PRESERVATION AREA P-2 SUBDISTRICT A-2

Within Preservation Area P-2 Subdistrict A-2, as shown on the map in Appendix A of this Chapter, the underlying parking provisions shall not apply. In lieu thereof, the parking regulations of the #Special Hudson Yards District#, as set forth in Section 93-80 (OFF-STREET PARKING REGULATIONS) shall apply.

#### 121-50-121-60 SUPPLEMENTAL REGULATIONS IN PRESERVATION AREA P-2 ANTI-HARASSMENT AND DEMOLITION REGULATIONS IN SUBDISTRICT A-2

In Preservation Area P-2 Subdistrict A-2, the provisions of Section 93-90 (HARASSMENT) and Section 93-91 (Demolition), inclusive, shall apply.

#### **<u>121-70</u> SPECIAL PERMIT FOR TRANSIENT HOTELS**

In the #Special Garment Center District#, the City Planning Commission may permit a #transient hotel# as listed in Use Group 5, including #motels#, #tourist cabins# or #boatels# as listed in Use Group 7, that is not otherwise permitted pursuant to Section 121-10 (SPECIAL USE REGULATIONS), provided that the Commission finds that:

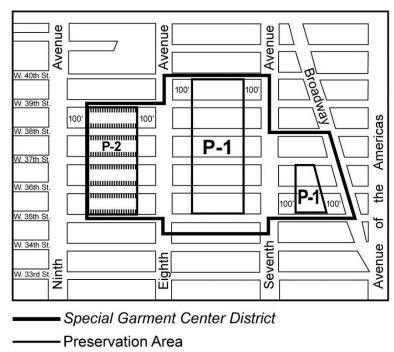
- (a) the location of such proposed #transient hotel# within the Special District will not impair the achievement of a diverse and harmonious mix of #commercial#, #manufacturing# and #community facility uses# within Subdistrict A-1 and of #residential#, #commercial#, #manufacturing# and #community facility uses# in Subdistrict A-2, consistent with the applicable district regulations;
- (b) such #transient hotel use# is consistent with the planning objectives of the Special District; and

(c) the design of such #transient hotel# is appropriate to its program and will not impair the character of the area.

The Commission may prescribe additional conditions and safeguards to minimize adverse effects on the character of the surrounding area.

#### Appendix A

Special Garment Center District Plan

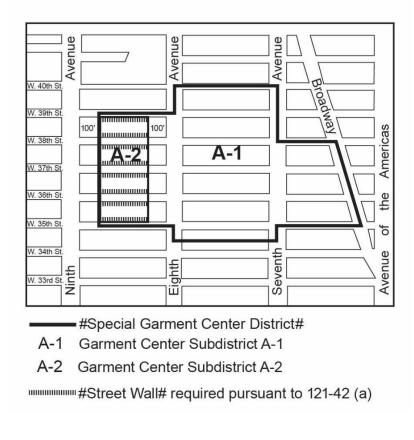


# [EXISTING]

Street Wall required pursuant to 121-32(a)

#### [PROPOSED]

#### Special Garment Center District and Subdistricts



\* \* \*

# L.U. NOS. AND ARE RELATED L.U. NO. \_\_\_\_\_ 1451 Franklin Avenue "Seacrest" Rezoning BROOKLYN CB - 9 C 180347 ZMK

Application submitted by Cornell Realty Management LLC pursuant to Sections 197-c and 201 of the New York City Charter for an amendment of the Zoning Map, Section No. 16d:

- 1. eliminating from within an existing R6A District a C1-3 District bounded by a line midway between President Street and Carroll Street, Franklin Avenue, Carroll Street, and a line 100 feet westerly of Franklin Avenue;
- 2. changing from an R6A District to an R8X District property bounded by:
  - a. a line midway between President Street and Carroll Street, Franklin Avenue, Carroll Street, and a line 300 feet westerly of Franklin Avenue; and

- b. Crown Street, Franklin Avenue, Montgomery Street, and a line 300 feet westerly of Franklin Avenue;
- 3. changing from an R8A District to an R8X District property bounded by Carroll Street, Franklin Avenue, Crown Street, and a line 300 feet westerly of Franklin Avenue; and
- 4. establishing within the proposed R8X District a C2-4 District bounded by:
  - a. a line midway between President Street and Carroll Street, Franklin Avenue, Carroll Street, and a line 100 feet westerly of Franklin Avenue; and
  - b. Crown Street, Franklin Avenue, Montgomery Street, and a line 100 feet westerly of Franklin Avenue;

as shown on a diagram (for illustrative purposes only) dated June 11, 2018, and subject to the conditions of CEQR Declaration E-405.

#### L.U. No. \_\_\_\_

# 1451 FRANKLIN AVENUE "SEACREST" REZONING BROOKLYN CB - 9 N 180348 ZRK

Application submitted by Cornell Realty Management LLC, pursuant to Section 201 of the New York City Charter, for an amendment of the Zoning Resolution of the City of New York, modifying Appendix F for the purpose of establishing a Mandatory Inclusionary Housing area.

Matter <u>underlined</u> is new, to be added; Matter <del>struck out</del> is to be deleted; Matter within # # is defined in Section 12-10;

\* \* \* indicates where unchanged text appears in the Zoning Resolution.

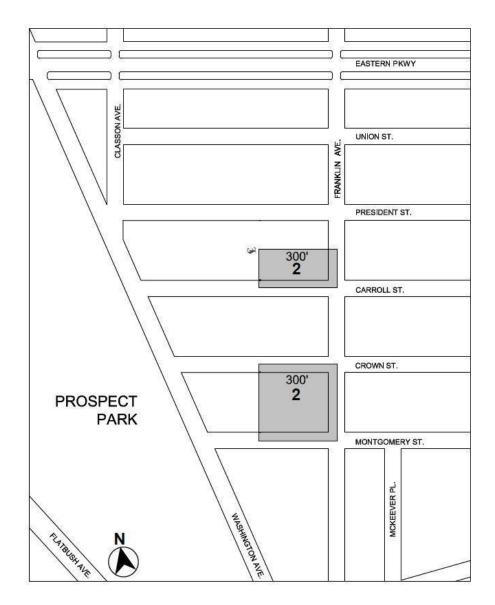
#### **APPENDIX F**

**Inclusionary Housing Designated Areas and Mandatory Inclusionary Housing Areas** 

\* \* \* BROOKLYN \* \* \* Brooklyn Community District 9

Map 2 – [date of adoption]

# [PROPOSED MAP]



Mandatory Inclusionary Housing Program areasee Section 23-154(d)(3)Area 2 [date of adoption] - MIH Program Option 1

Portion of Community District 9, Brooklyn

# L.U. NOS. AND ARE RELATED L.U. NO. \_\_\_ MARCUS GARVEY VILLAGE

# **BROOKLYN CB - 16**

C 180485 HAK

Application submitted by the Department of Housing Preservation and Development (HPD)

- 1. pursuant to Article 16 of the General Municipal Law of New York State for:
  - a) the designation of properties located at 763 Thomas S. Boyland Street (Block 3587, Lot 27) and Chester Street (Block 3588, Lots 32, 33, 34, 35 and 36) as an Urban Development Action Area; and
  - b) an Urban Development Action Area Project for such area; and
- 2. pursuant to Section 197-c of the New York City Charter for the disposition of such property to a developer to be selected by HPD;

to facilitate seven eight- and nine-story mixed-use buildings with approximately 724 affordable housing units, community facility and commercial space.

# L.U. NO. \_\_ MARCUS GARVEY VILLAGE

# **BROOKLYN CB - 16**

Application submitted by the Department of Parks and Recreation and the Department of Citywide Administrative Services, pursuant to Section 197-c of the New York City Charter, for the site selection and acquisition of property located on Bristol Street between Blake Avenue and Dumont Avenue (Block 3559, p/o Lot 1) for use as a community garden.

#### L.U. NO. \_\_\_\_ Marcus Garvey Village

# **BROOKLYN CB - 16**

Application submitted by Brownsville Livonia Associates LLC, pursuant to Section 201 of the New York City Charter, for an amendment of the Zoning Resolution of the City of New York, modifying Appendix F for the purpose of establishing a Mandatory Inclusionary Housing area.

Matter <u>underlined</u> is new, to be added; Matter <del>struck out</del> is to be deleted; Matter within # # is defined in Section 12-10; \* \* \* indicates where unchanged text appears in the Zoning Resolution.

# N 180487 ZRK

C 180486 PCK

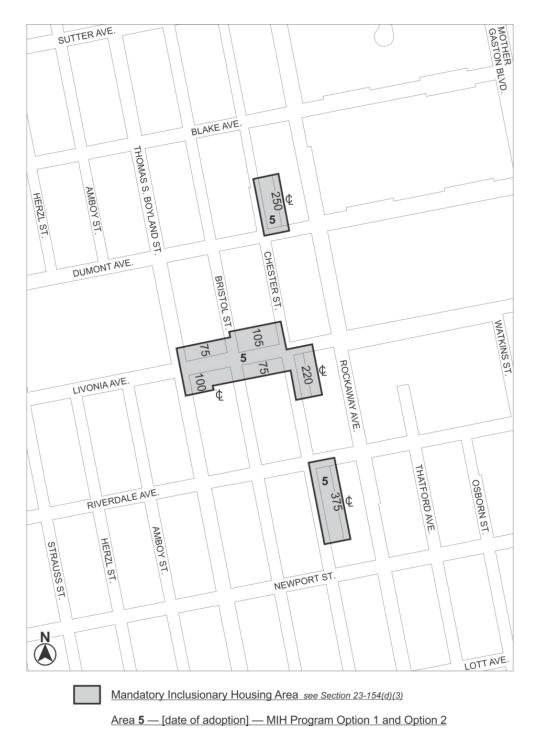
#### 34

#### **APPENDIX F Inclusionary Housing Designated Areas and Mandatory Inclusionary Housing** Areas

\* \* \* \* \* \* Brooklyn Community District 16 \* \* \*

Map 4 – [date of adoption]

BROOKLYN



Portion of Community District 16, Brooklyn

# L.U. NO. \_\_\_\_ Marcus Garvey Village

# **BROOKLYN CB - 16**

C 180488 ZSK

Application submitted by Brownsville Livonia Associates LLC pursuant to Sections 197-c and 201 of the New York City Charter for the grant of special permits pursuant to the following sections of the Zoning Resolution:

- Section 74-743(a)(1) to allow the distribution of lot coverage without 1. regard for zoning lot lines; and
- Section 74-743(a)(2) to allow for the location of buildings without 2. regard for distance between buildings regulations of Section 23-711 (Standard minimum distance between buildings), and the height and setback regulations of Sections 23-66 (Height and Setback Requirements for Quality Housing Buildings) and 35-65 (Height and Setback Requirements for Quality Housing Buildings);

in connection with a proposed mixed-use development, within a Large-Scale General Development, on property generally bounded by Blake Avenue, Rockaway Avenue, Newport Street, and Thomas S. Boyland Street (Block 3559, Lot 1; Block 3560, Lot 1; Block 3573, Lot 1; Block 3574, Lot 1; Block 3575, Lot 11; Block 3587, Lots 1, 27; Block 3588, Lots 1, 27, 32-36; Block 3589, Lot 21; Block 3601, Lot 26; and Block 3602, Lot 12), in R6, R7-2\*, and R7-2/C2-4\* Districts.

\*Note: The site is proposed to be rezoned by changing an R6 District to R7-2 and R7-2/C2-4 Districts under a concurrent related application for a Zoning Map change (C 180489 ZMK).

# L.U. NO. MARCUS GARVEY VILLAGE

# **BROOKLYN CB - 16**

#### C 180489 ZMK

Application submitted by Brownsville Livonia Associates LLC pursuant to Sections 197-c and 201 of the New York City Charter for the amendment of the Zoning Map, Section No. 17d:

- changing from an R6 District to an R7-2 District at property bounded by: 1.
  - Chester Street, a line 250 feet northwesterly of Dumont Avenue, a line a. midway between Chester Street and Rockaway Avenue, and Dumont Avenue:
  - Thomas S. Boyland Street, a line 75 feet northwesterly of Livonia b. Avenue, Bristol Street, a line 105 feet northwesterly of Livonia Street, Livonia Avenue, a line Avenue, Chester

midway between Chester Street and Rockaway Avenue, a line 220 feet southeasterly of Livonia Avenue, Chester Street, a line 75 feet southeasterly of Livonia Avenue, a line midway between Bristol Street and Thomas S. Boyland Street, and a line 100 feet southeasterly of Livonia Avenue;

- c. Chester Street, Riverdale Avenue, a line midway between Chester Street and Rockaway Avenue, and a line 375 feet southeasterly of Riverdale Avenue; and
- 2. establishing within a proposed R7-2 District a C2-4 District bounded by Thomas S. Boyland Street, a line 75 feet northwesterly of Livonia Avenue, Bristol Street, a line 105 feet northwesterly of Livonia Avenue, Chester Street, Livonia Avenue, a line midway between Chester Street and Rockaway Avenue, a line 100 feet southeasterly of Livonia Avenue, Chester Street, a line 75 feet southeasterly of Livonia Avenue, a line midway between Bristol Street and Thomas S. Boyland Street, and a line 100 feet southeasterly of Livonia Avenue;

#### L.U. No. \_\_\_\_

#### MARCUS GARVEY VILLAGE

# **BROOKLYN CB - 16**

# C 180490 ZSK

Application submitted by Brownsville Livonia Associates LLC pursuant to Sections 197-c and 201 of the New York City Charter for the grant of a special permit pursuant to Section 74-532 to waive the number of required accessory residential off-street parking spaces required by Section 25-23, in connection with a proposed mixed-use development within a Large Scale General Development, on property generally bounded by Blake Avenue, Rockaway Avenue, Newport Street, and Thomas S. Boyland Street (Block 3559, Lot 1; Block 3560, Lot 1; Block 3573, Lot 1; Block 3574, Lot 1; Block 3575, Lot 11; Block 3587, Lots 1, 27; Block 3588, Lots 1, 27, 3236; Block 3589, Lot 21; Block 3601, Lot 26; and Block 3602, Lot 12) in R6, R7-2\*, and R7-2/C2-4\* Districts.

\*Note: The site is proposed to be rezoned by changing from an R6 District to R7-2 and R7-2/C2-4 Districts under a concurrent related application for a Zoning Map change (C 180489 ZMK).

#### SUBCOMMITTEE ON LANDMARKS, PUBLIC SITING AND MARITIME USES

The Subcommittee on Landmarks, Public Siting and Maritime Uses will hold a public hearing on the following matters in the **Council Committee Room**, 16<sup>th</sup> Floor, 250 **Broadway**, New York, N.Y. 10007, commencing at 12:00 P.M. on Thursday, November 15, 2018:

#### L.U. No. 238

#### **238 PRESIDENT STREET HOUSE**

#### **BROOKLYN CB - 6**

#### 20195089HIK (N 190130 HIK)

The proposed designation by the Landmark Preservation Commission [DL-510/LP-2612] pursuant to Section 3020 of the 238 President Street House located at 238 President Street (Tax Map Block 351, Lot 12), as a historic landmark.

#### L.U. No. 239

# HANS CHRISTIAN MEMORIAL KINDERGARTENBROOKLYN CB - 620195088 HIK (N 190129 HIK)

The proposed designation by the Landmark Preservation Commission [DL-510/LP-2611] pursuant to Section 3020 of the New York City Charter of Hans S Christian Memorial Kindergarten, located at 236 President Street (Tax Map Block 351, Lot 10), as a historic landmark.

# L.U. NO. 256 DOT BROOKLYN FLEET SERVICES

#### **BROOKLYN CB - 6**

C 180418 PCK

Application submitted by the Department of Transportation and the Department of Citywide Administrative Services, pursuant to Section 197-c of the New York City Charter, for the site selection and acquisition of property located at 25 14th Street (Block 1031, Lots 1, 62, 67, and 71) for a fleet vehicle maintenance and repair facility.

#### L.U. No. 218

The public hearing on this item was held on November 1, 2018 and <u>closed</u>. It was laid over by the Subcommittee on Landmarks, Public Siting and Maritime Uses

# 550 MADISON AVENUE LANDMARKMANHATTAN CB - 520195035 HIM (N 190044 HIM)

The proposed designation by the Landmark Preservation Commission [DL-509/LP-2600] pursuant to Section 3020 of the New York City Charter of the former AT&T Corporate Headquarters Building located at 550 Madison Avenue (aka 550-570 Madison Avenue, 13-29 East 55<sup>th</sup> Street, 14-25 East 56<sup>th</sup> Street) Tax Map Block 1291, Lots 10, as historic landmarks.

#### SUBCOMMITTEE ON PLANNING, DISPOSITIONS AND CONCESSIONS

The Subcommittee on Planning, Dispositions and Concessions will hold a public hearing on the following matters in the **Council Committee Room**, 16<sup>th</sup> Floor, 250 **Broadway**, New York City, New York 10007, commencing at 2:00 P.M., Thursday, November 15, 2018:

# L.U. NO. 257 Clinton URA Site 7

#### **MANHATTAN CB - 4**

20195170 HAM

Application submitted by the Department of Housing Preservation and Development for the amendment of paragraphs 2 and 3 of Resolution 527 of the year 2014, which approved an exemption from real property taxes pursuant to Article XI of the Private Housing Finance Law, to authorize HPD to extend the completion date and to extend the tax exemption to the commercial space in the Exemption Area while it is under construction, for property located at 538-548 West (Block 1081, p/o Lot 1), Borough of Manhattan, Council District 3, Community District 4.

# L.U. NO. 258 590 Southern Boulevard HDFC

# BRONX CB - 2

# Application submitted by the New York City Department of Housing Preservation and Development for the approval of an exemption from real property taxes pursuant to Article XI of the Private Housing Finance Law for property located at 590 Southern Boulevard (Block 2603, Lot 24), Borough of the Bronx, Council District 8, Community District 2.

# L.U. No. 232

The public hearing on this item was held on November 1, 2018 and <u>closed</u>. It was laid over by the Subcommittee on Planning, Dispositions and Concessions

#### **PARK AND ELTON APARTMENTS**

# **BRONX CBs - 1 and 3**

# 20195065 HAX

20195171 HAX

Application submitted by the New York City Department of Housing Preservation and Development pursuant to Article 16 of the General Municipal Law for approval of an Urban Development Action Area Project, a new real property tax exemption for the Disposition Area or Exemption Area pursuant to Section 577 of Article XI of the Private Housing Finance Law for properties located at 451 East 159<sup>th</sup> Street (Block 2381, Lot 43) and 3120 Park Avenue (Block 2418, Lot 6) in Community Districts 1 and 3, Borough of the Bronx, Council District 17.

# L.U. No. 240

The public hearing on this item was held on November 1, 2018 and <u>closed</u>. It was laid over by the Subcommittee on Planning, Dispositions and Concessions

# MEC 125TH STREET

# MANHATTAN CB - 8

Application submitted by the New York City Department of Housing Preservation and Development pursuant to Article 16 of the General Municipal Law for approval of an Urban Development Action Area Project, a new real property tax exemption for the Disposition Area or Exemption Area pursuant to Section 577 of Article XI of the Private Housing Finance Law for properties located at 125<sup>th</sup> Street (Block 1790, Lot 1, 3, 5, 6, p/o 8, 41, 44, 45, 46, and 101 in Community Districts 8, Borough of Manhattan, Council District 11.

# 20195151 HAM

# THE LAND USE COMMITTEE

The Land Use Committee will hold a meeting in the **Committee Room, City Hall,** New York City, New York 10007, commencing at **11:00 A.M. on Tuesday, November 20, 2018**, to consider all items reported out of the Subcommittees at the meetings held November 15, 2018, and conduct such other business as may be necessary.