

COUNCIL OF THE CITY OF NEW YORK

CALENDAR OF THE LAND USE COMMITTEE FOR THE WEEK OF JULY 16, 2018 – JULY 20, 2018

RAFAEL SALAMANCA, JR., Chair, Land Use Committee

FRANCISCO P. MOYA, Chair, Subcommittee on Zoning and Franchises

ADRIENNE ADAMS, Chair, Subcommittee on Landmarks, Public Siting and Maritime Uses

BEN KALLOS, *Chair*, Subcommittee on Planning, Dispositions and Concessions

http://legistar.council.nyc.gov/Calendar.aspx

Table of Contents

<u>Item No.</u> Pa		ge	
Subcommittee on Zoning & Franchises Public Hearing/Meeting Scheduled for 07/17/18 Commencing at 9:30 A.M.			
1.	The Post Office (L.U. No. 141)	3	
2.	Nobody Is Perfect (L.U. No. 142)	3	
3.	Papasito (L.U. No. 143)	3	
4.	East 33 rd Street Rezoning (L.U. Nos. 147, 148)	4-5	
5.	40-31 82 nd Street Rezoning (Pre. L.Us.)	6-7	
6.	1601 DeKalb Avenue Rezoning (Pre. L.Us.)	7-9	
	committee on Landmarks, Public Siting & Maritime Uses Public Hear ting Scheduled for 07/17/18 Commencing at 12:00 P.M.	ing/	
7.	Coney Island Riegelmann Boardwalk (L.U. No. 154)	10	
	committee on Planning, Dispositions & Concessions Public Hearing/ting Scheduled for 07/17/18 Commencing at 2:00 P.M.		
8.	1019-1029 Fulton Street (L.U. Nos. 149, 150)	10-11	
9.	North Conduit Demapping (L.U. No. 155)	11-12	
10.	Balton Commons (L.U. No. 156)	12	
11.	286 West 151st Street (L.U. No. 157)	12	
12.	NHP-Hope Homes Cluster Amendment (L.U. No. 158)	13	
13.	490 East 181st Street (L.U. No. 159)	13	
14.	1103 Franklin Avenue (L.U. No. 160)	13	
15.	Small Homes Rehab-NYCHA (SQVH Cluster II) (L.U. No. 161)	14	
16.	Friendset Apartments (Pre. L.U.)	14	

The Land Use Committee meeting scheduled for 07/18/18 will commence at 9:30 A.M. in the Committee Room, City Hall

SUBCOMMITTEE ON ZONING AND FRANCHISES

The Subcommittee on Zoning and Franchises will hold a public hearing on the following matters in the Committee Room, City Hall, New York City, New York 10007, commencing at 9:30 A.M., Tuesday, July 17, 2018:

L.U. No. 141 THE POST OFFICE

BROOKLYN CB - 1

20185395 TCK

Application pursuant to Section 20-226 of the Administrative Code of the City of New York concerning the petition of Queen Bear, LLC, d/b/a Post Office, for a new revocable consent to establish, maintain and operate an unenclosed sidewalk café located at 188 Havemeyer Street.

L.U. No. 142 NOBODY IS PERFECT

MANHATTAN CB - 3

20185534 TCM

Application pursuant to Section 20-226 of the Administrative Code of the City of New York concerning the petition of 235 East 4th Inc., d/b/a Nobody is Perfect, for a new revocable consent to establish, maintain and operate an unenclosed sidewalk café located at 235 East 4th Street.

L.U. No. 143 Papasito

MANHATTAN CB - 12

20185405 TCM

Application pursuant to Section 20-226 of the Administrative Code of the City of New York concerning the petition of Vida Mexicana Inc., d/b/a Papasito, for a renewal revocable consent to continue, maintain and operate an unenclosed sidewalk café located at 223 Dyckman Street.

L.U. Nos. 147 and 148 are Related L.U. No. 147

EAST 33RD STREET REZONING

MANHATTAN CB - 6

C 170380 ZMM

Application submitted by 33rd Street Acquisition LLC pursuant to Sections 197-c and 201 of the New York City Charter for an amendment of the Zoning Map, Section No.8d, changing from an existing R8A District to a C1-9A District property bounded by a line midway between East 33rd Street and East Thirty-Fourth Street, a line 100 feet westerly of First Avenue, East 33rd Street, and a line 300 feet westerly of First Avenue, as shown on a diagram (for illustrative purposes only) dated January 16th, 2018, and subject to conditions of CEQR Declaration E-458.

L.U. No. 148 EAST 33RD STREET REZONING

MANHATTAN CB - 6

N 170381 ZRM

Application submitted by 33rd Street Acquisition, LLC, pursuant to Section 201 of the New York City Charter, for an amendment of the Zoning Resolution of the City of New York, modifying Appendix F for the purpose of establishing a Mandatory Inclusionary Housing area.

Matter <u>underlined</u> is new, to be added;

Matter struck out is to be deleted;

Matter within # # is defined in Section 12-10;

* * indicates where unchanged text appears in the Zoning Resolution.

* * *

APPENDIX F

Inclusionary Housing Designated Areas and Mandatory Inclusionary Housing Areas

* * *

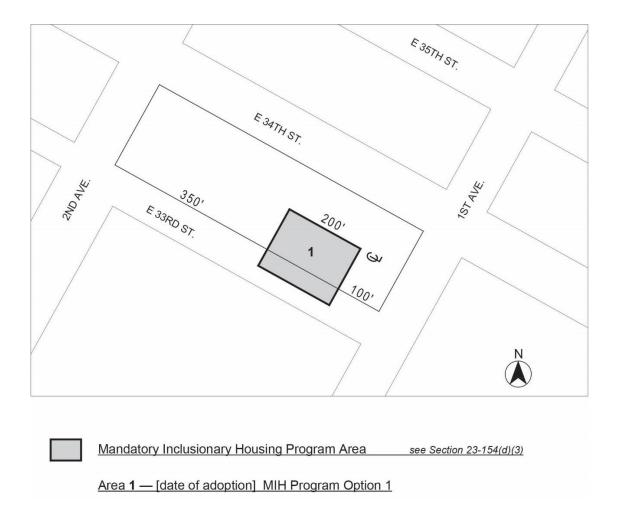
MANHATTAN

* * *

Manhattan Community District 6

* * *

Map 2 – [date of adoption]



Portion of Community District 6, Manhattan

* * *

40-31 82ND STREET REZONING

QUEENS CB-4

C 180098 ZMQ

Application submitted by AA 304 GC TIC LLC pursuant to Sections 197-c and 201 of the New York City Charter for an amendment of the Zoning Map, Section No. 9d:

- 1. eliminating from within an existing R6 District a C1-3 District bounded by a line 180 feet southerly of Roosevelt Avenue, Baxter Avenue, the northwesterly centerline prolongation of Ithaca Street, and 82nd Street; and
- 2. changing from an R6 District to a C4-5X District property bounded by a line 180 feet southerly of Roosevelt Avenue, Baxter Avenue, the northwesterly centerline prolongation of Ithaca Street, and 82nd Street;

as shown on a diagram (for illustrative purposes only) dated January 29, 2018, and subject to the conditions of CEQR Declaration E-463.

PRECONSIDERED L.U. 40-31 82ND STREET REZONING

QUEENS CB-4

N 180099 ZRQ

Application submitted by AA 304 GC TIC, LLC, pursuant to Section 201 of the New York City Charter, for an amendment of the Zoning Resolution of the City of New York, modifying Appendix F for the purpose of establishing a Mandatory Inclusionary Housing area.

Matter underlined is new, to be added;

Matter struck out is to be deleted;

Matter within # # is defined in Section 12-10;

* * indicates where unchanged text appears in the Zoning Resolution.

* * *

APPENDIX F

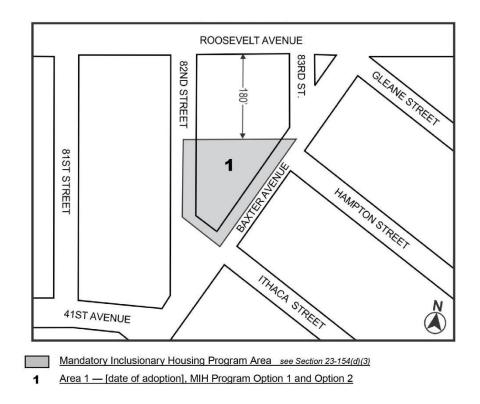
Inclusionary Housing Designated Areas and Mandatory Inclusionary Housing Areas

QUEENS

* * *

Queens Community District 4

Map 1 - [date of adoption]



Portion of Community District 4, Queens

* * *

PRECONSIDERED L.U. 1601 DEKALB AVENUE REZONING

BROOKLYN CB-4

C 180148 ZMK

Application submitted by 1601 DeKalb Avenue Owner, LLC, pursuant to Sections 197-c and 201 of the New York City Charter for an amendment of the Zoning Map, Section No. 13b:

1. changing from an R6 District to an R6B District property bounded by Hart

Street, a line 400 feet northeasterly of Irving Avenue, DeKalb Avenue, and a line 350 feet northeasterly of Irving Avenue;

- 2. changing from an M1-1 District to an R7A District property bounded by Hart Street, Wyckoff Avenue, DeKalb Avenue, and a line 400 feet northeasterly of Irving Avenue; and
- 3. establishing within the proposed R7A District a C2-4 District bounded by Hart Street, Wyckoff Avenue, DeKalb Avenue, and a line 100 feet southwesterly of Wyckoff Avenue;

as shown on a diagram (for illustrative purposes only) dated February 12, 2018, and subject to the conditions of CEQR Declaration E-465.

PRECONSIDERED L.U. 1601 DEKALB AVENUE REZONING

BROOKLYN CB-4

N 180149 ZRK

Application submitted by 1601 DeKalb Avenue Owner, LLC, pursuant to Section 201 of the New York City Charter, for an amendment of the Zoning Resolution of the City of New York, modifying Appendix F for the purpose of establishing a Mandatory Inclusionary Housing area.

Matter <u>underlined</u> is new, to be added;

Matter struck out is to be deleted;

Matter within # # is defined in Section 12-10;

* * indicates where unchanged text appears in the Zoning Resolution.

* * *

APPENDIX F

Inclusionary Housing Designated Areas and Mandatory Inclusionary Housing Areas

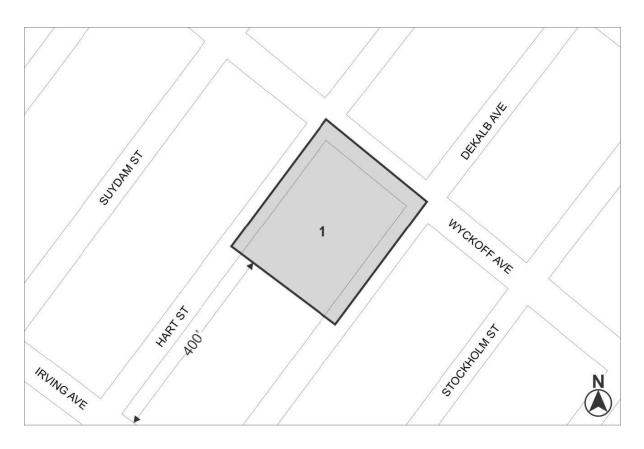
BROOKLYN

* * *

Brooklyn Community District 4

* * *

Map 2 - [date of adoption]



Mandatory Inclusionary Housing Program Area see Section 23-154(d)(3)

Area 1 [date of adoption] — MIH Program Option 1 and Option 2

Portion of Community District 4, Brooklyn

* * *

SUBCOMMITTEE ON LANDMARKS, PUBLIC SITING AND MARITIME USES

The Subcommittee on Landmarks, Public Siting and Maritime Uses will hold a public hearing on the following matter in the **Committee Room, City Hall,** New York, N.Y. 10007, commencing at **12:00 P.M. on Tuesday, July 17, 2018**:

L.U. No. 154 CONEY ISLAND RIEGELMANN BOARDWALK BROOKLYN CB - 13 20185414 HIK (N 180454 HIK)

The proposed designation by the Landmark Preservation Commission [DL-506/LP-2583] pursuant to Section 3020 of the New York City Charter of the Coney Island Riegelmann Boardwalk, located between West 37th and Brighton 15th Streets on the oceanfront in Coney Island and Brighton Beach, Brooklyn, as a scenic landmark.

SUBCOMMITTEE ON PLANNING, DISPOSITIONS AND CONCESSIONS

The Subcommittee on Planning, Dispositions and Concessions will hold a public hearing on the following matters in the **Committee Room, City Hall,** New York City, New York 10007, commencing at **2:00 P.M., Tuesday, July 17, 2018:**

L.U. NOS 149 AND 150 ARE RELATED L.U. NO. 149 1019-1029 FULTON STREET

BROOKLYN CB - 2

C 180244 HAK

Application submitted by the Department of Housing Preservation and Development (HPD):

- 1) pursuant to Article 16 of the General Municipal Law of New York State for;
 - a) the designation of property located at 1027-9 Fulton Street (Block 1991,

Lots 2 & 3) as an Urban Development Action Area; and

- b) Urban Development Action Area Project (UDAAP) for such area; and
- 2) pursuant to Section 197-c of the New York City Charter for the disposition of such property to a developer to be selected by HPD;
- 3) pursuant to Section 74-533 of the Zoning Resolution for the grant of a special permit;
 - a) to waive accessory off-street residential parking spaces;

to facilitate a multi-story building containing residential and commercial space in the Borough of Brooklyn, Community District 2.

L.U. No. 150 1019-1029 FULTON STREET

BROOKLYN CB - 2

C 180245 ZSK

Application submitted by the NYC Department of Housing Preservation and Development and Fulton Star LLC pursuant to Sections 197-c and 201 of the New York City Charter for the grant of a special permit pursuant to Section 74-533 of the Zoning Resolution to waive all required accessory off-street parking spaces for dwelling units in a proposed mixed use development within a Transit Zone, that includes at least 20 percent of all dwelling units as income-restricted housing units as defined in Section 12-10 (DEFINITIONS), on property located on the west side of Downing Street between Putnam Avenue and Fulton Street (Block 1991, Lot 1, 2, 3, 4, 5, 6, 7, 16, & 106), in an R7A/C2-4 District.

L.U. No. 155 NORTH CONDUIT DEMAPPING

QUEENS CB - 13

C 140187 MMQ

Application, submitted by 219-25 LLC pursuant to Sections 197-c and 199 of the New York City Charter and Section 5-430 *et seq.* of the New York City Administrative Code for an amendment to the City Map involving:

• the elimination, discontinuance and closing of a portion of North Conduit

Avenue between Springfield Boulevard and 144th Avenue;

the adjustment of grades and block dimensions necessitated thereby;

including authorization for any acquisition or disposition of real property related thereto in accordance with Map No. 5025 dated May 12, 2017 and signed by the Borough President.

L.U. No. 156 BALTON COMMONS

MANHATTAN CB - 10

C 180249 HAM

Application submitted by the Department of Housing Preservation and Development (HPD)

- 1. pursuant to Article 16 of the General Municipal Law of New York State for:
 - a) the designation of property located at 263-267 West 126th Street (Block 1932, Lots 5, 7 and 107), as an Urban Development Action Area; and
 - b) an Urban Development Action Area Project for such area; and
- 2. pursuant to Section 197-c of the New York City Charter for the disposition of such property to a developer selected by HPD

to facilitate a 7-story building containing residential, community facility and commercial space.

L.U. No. 157 286 WEST 151ST STREET

MANHATTAN CB - 10

20185529 HAM

Application submitted by the New York City Department of Housing Preservation and Development pursuant to Section 577 of Article XI of the Private Housing Finance Law for approval of a new real property tax exemption for property located at Block 2036, Lot 53, and termination of the prior exemption, Community District 10, Borough of Manhattan, Council District 9.

NHP-HOPE HOMES CLUSTER AMENDMENT

MANHATTAN CB - 11

20185530 HAM

Application submitted by the New York City Department of Housing Preservation and Development pursuant to Article 16 of the General Municipal Law for an amendment to a previously amended approved Urban Development Action Area Act Tax Exemption for properties located at 20 East 125th Street (Block 1749 Lot 61), 36 East 126th Street (Block 1750 Lot 58), 38 East 126th Street (Block 1750 Lot 57), 50 East 127th Street a.k.a 1991 Madison Avenue (Block 1751 Lot 50), 118 East 117th Street (Block 1644 Lot 65), 215 East 120th Street (Block 1785 Lot 8), 217 East 118th Street (Block 1783 Lot 109), 219 East 118th Street (Block 1783 Lot 10), 328 East 120th Street (Block 1796 Lot 41), 345 East 119th Street (Block 1796 Lot 21), 424 East 119th Street (Block 1806 Lot 37), 425 East 118th Street (Block 1806 Lot 111), 429 East 119th Street (Block 1807 Lot 113), and 2328 Second Avenue (Block 1796 Lot 4). Community District 11, Borough of Manhattan, Council Districts 8 and 9.

L.U. No. 159 490 East 181st Street

BRONX CB-6

20185531 HAX

Application submitted by the New York City Department of Housing Preservation and Development pursuant to Section 577 of Article XI of the Private Housing Finance Law for approval of a new real property tax exemption for property located at Block 3047, Lot 14, and termination of the prior exemption, Community District 6, Borough of the Bronx, Council District 15.

L.U. No. 160 1103 Franklin Avenue

BRONX CB-3

20185532 HAX

Application submitted by the New York City Department of Housing Preservation and Development pursuant to Section 577 of Article XI of the Private Housing Finance Law for approval of a new real property tax exemption for property located at Block 2608 Lot 22, and termination of the prior exemption, Community District 3, Borough of the Bronx, Council District 16.

SMALL HOMES REHAB-NYCHA (SQVH CLUSTER II) AMENDMENT QUEENS CBs - 10 and 12 20185533 HAQ

Application submitted by the New York City Department of Housing Preservation and Development pursuant to Article 16 of the General Municipal Law for an amendment to a previously approved Urban Development Action Area Project and Tax Exemption located at 116-02 139th Street (Block 11996, Lot 131), 117-31 135th Street (Block 11699, Lot 51), 129-23 135th Place (Block 11775, Lot 206), 129-41 135th Street (Block 11774, Lot 550), 129-59 135th Street (Block 11774, Lot 559), 130-15 135th Place (Block 11781, Lot 267), 130-16 149th Street (Block 12111, Lot 49), 131-15 Sutter Avenue (Block 11755, Lot 5), 133-16 Van Wyck Expwy (Block 11796, Lot 7), 133-18 134th Street (Block 11793, Lot 74), 147-06 Sutter Avenue (Block 12106, Lot 24), 107-34 Princeton Street (Block 10081, Lot 19), 111-14 169th Street (Block 10206, Lot 37), 115-41 147th Street (Block 11992, Lot 97), 150-22 118th Avenue (Block 12205, Lot 12), 167-08 110th Avenue aka Brinkerhoff Avenue (Block 10195, Lot 4), 114-47 Inwood Street (Block 11976, Lot 45), and 145-36 111th Avenue (Block 11962, Lot 43), Community Districts 10 and 12, Borough of Queens, Council District 28.

PRECONSIDERED L.U. FRIENDSET APARTMENTS

BROOKLYN CB - 13

20185538 HAK

Application submitted by the New York City Department of Housing Preservation and Development pursuant to Section 577 of Article XI of the Private Housing Finance Law for approval of a new real property tax exemption for property located at Block 7046, Lot 1, and termination of the prior exemption, Community District 13, Borough of Brooklyn, Council District 47.

THE LAND USE COMMITTEE

The Land Use Committee will hold a meeting in the Committee Room, City Hall, New York City, New York 10007, commencing at 9:30 A.M. on Wednesday, July 18, 2018, to consider all items reported out of the Subcommittees at the meetings held Tuesday, July 17, 2018, and conduct such other business as may be necessary.