

COUNCIL OF THE CITY OF NEW YORK

CALENDAR OF THE LAND USE COMMITTEE FOR THE WEEK OF AUGUST 21, 2017 – AUGUST 25, 2017

DAVID G. GREENFIELD, Chair, Land Use Committee

DONOVAN J. RICHARDS, Chair, Subcommittee on Zoning and Franchises

PETER KOO, *Chair*, Subcommittee on Landmarks, Public Siting and Maritime Uses

RAFAEL SALAMANCA, JR., *Chair*, Subcommittee on Planning, Dispositions and Concessions

http://legistar.council.nyc.gov/Calendar.aspx

Table of Contents

| Subcomn | nittee on Zoning & Franchises | Page | | |
|--|---|-------|--|--|
| 1. | Handcraft Kitchen & Cocktails (L.U. 709) | 2 | | |
| 2. | Made in Puerto Rico Latin Cuisine & Sports Bar (L.U. 710) | 2 | | |
| 3. | While We Were Young (L.U. 711) | 2 | | |
| 4. | Special West Chelsea District Text Amendment (L.U. 729) | 3 | | |
| 5. | 50 Nevins Street Rezoning (L.Us 730, 731) | 3-5 | | |
| 6. | 40 Wooster Street (L.U. 732) | 6 | | |
| 7. | 462 Broadway (L.Us 716, 717) | 6-7 | | |
| 8. | Ebenezer Plaza (L.Us 718, 719) | 7-9 | | |
| 9. | 34 th Street Heliport (L.U. 720) | 10 | | |
| 10. | Downtown Far Rockaway Development Plan (L.Us 721-726) | 10-16 | | |
| Subcomn | nittee on Planning, Dispositions & Concessions | | | |
| 11. | Polyclinic Apartments (L.U. 728) | 17 | | |
| 12. | 126 th Street Bus Depot (L.Us 733-736) | 17-20 | | |
| 13. | 1618 Fulton Street (L.U. 737) | 21 | | |
| 14. | Caton Flats (L.U. 738) | 21 | | |
| 15. | Small Homes Rehab –NYCHA (SQVH –Cluster II), (L.U. 742) |) 22 | | |
| Subcommittee on Landmarks, Public Siting & Maritime Uses | | | | |
| 1. | Manhattan District 11 Garage & Lot Cleaning Unit (L.U. 727) | 23 | | |
| Land Use Committee | | | | |

NOTE: The meeting of the Subcommittee on Landmarks, Public Siting & Maritime Uses has been changed to Tuesday, August 22, 2017 commencing at 10:30 A.M. in the Committee Room, City Hall.

SUBCOMMITTEE ON ZONING AND FRANCHISES

The Subcommittee on Zoning and Franchises will hold a public hearing on the following matters in the Council Committee Room, 16th Floor, 250 Broadway, New York City, New York 10007, commencing at 9:30 A.M., Monday, August 21, 2017:

L.U. No. 709 HANDCRAFT KITCHEN & COCKTAILS **MANHATTAN CB - 6**

Application pursuant to Section 20-226 of the Administrative Code of the City of New York concerning the petition of CRC Hospitality Group LLC, d/b/a Handcraft Kitchen & Cocktails, for a new revocable consent to maintain and operate an unenclosed sidewalk café located at 367 3rd Avenue or 200 East 27th Street.

L.U. No. 710

MADE IN PUERTO RICO LATIN CUISINE AND SPORTS BAR **BRONX CB - 10** 20175396 TCX

Application pursuant to Section 20-226 of the Administrative Code of the City of New York concerning the petition of MIPR Inc., d/b/a Made in Puerto Rico Latin Cuisine and Sports Bar, for a new revocable consent to maintain and operate an unenclosed sidewalk café located at 3363 East Tremont Avenue.

L.U. No. 711 WHILE WE WERE YOUNG

MANHATTAN CB - 2

Application pursuant to Section 20-226 of the Administrative Code of the City of New York concerning the petition of While We Were Young, LLC, d/b/a While We Were Young, for a new revocable consent to maintain and operate an unenclosed sidewalk café located at 183 West 10th Street.

2

20175465 TCM

20175461 TCM

SPECIAL WEST CHELSEA DISTRICT TEXT MANHATTAN CB - 4 N 170389 ZRM

Application submitted by Friends of the High Line and Department of Parks and Recreation, pursuant to Section 201 of the New York City Charter, for an amendment of the Zoning Resolution of the City of New York, modifying special regulations for zoning lots adjacent to the High Line in Article IX, Chapter 8 (Special West Chelsea District), Borough of Manhattan, Community District 4.

L.U. NOS. 730 AND 731 ARE RELATED L.U. NO. 730 50 NEVINS STREET REZONING B = 2

BROOKLYN CB - 2

Application submitted by Institute for Community Living pursuant to Sections 197-c and 201 of the New York City Charter for an amendment of the Zoning Map, Section No. 16c, by changing from a C6-1 District to a C6-4 District property bounded by Schermerhorn Street, Nevins Street, a line midway between Schermerhorn Street and State Street, and a line 100 feet northwesterly of Nevins Street, Borough of Brooklyn, Community District 2, subject to the conditions of CEQR Declaration E-421.

L.U. No. 731 50 Nevins Street Rezoning

BROOKLYN CB - 2

N 170030 ZRK

C 170029 ZMK

Application submitted by the Institute for Community Living (ICL) pursuant to Section 201 of the New York City Charter, for an amendment of the Zoning Resolution of the City of New York, modifying Appendix F, for the purpose of establishing a Mandatory Inclusionary Housing area, Borough of Brooklyn, Community District 2.

Matter <u>underlined</u> is new, to be added;

Matter struck out is to be deleted;

Matter within # # is defined in Section 12-10;

* * * indicates where unchanged text appears in the Zoning Resolution

ARTICLE X

SPECIAL PURPOSE DISTRICTS

Chapter 1 Special Downtown Brooklyn District

* * *

101-02 General Provisions

* * *

<u>101-021</u> <u>Applicability of Inclusionary Housing program</u>

In #Mandatory Inclusionary Housing areas#, as specified in APPENDIX F of this Resolution, the provisions of Sections 23-154 (Inclusionary Housing) and 23-90 (INCLUSIONARY HOUSING), shall apply, except as superseded, supplemented or modified by the provisions of this Chapter.

* * *

APPENDIX F Inclusionary Housing Designated Areas and Mandatory Inclusionary Housing Areas

| * | * | * | |
|---|---|---|--|
| | | | |
| | | | |
| * | * | * | |
| | | | |
| | | | |

BROOKLYN

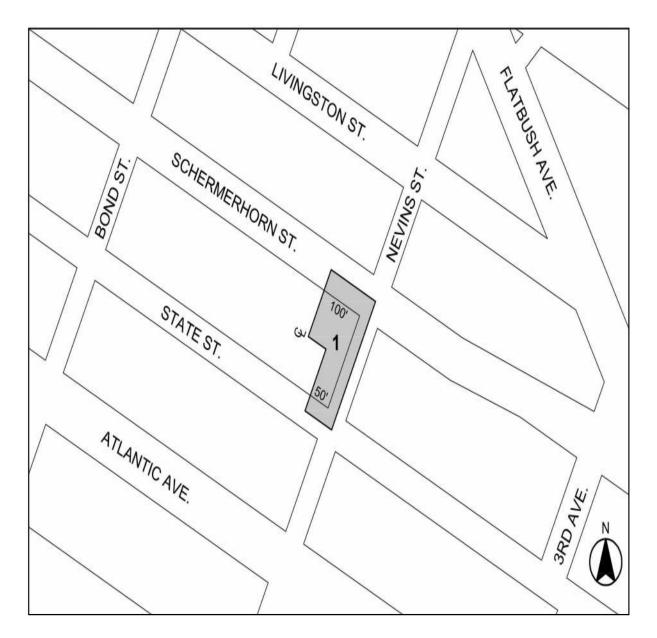
Brooklyn Community District 2

* * *

In portions of the #Special Downtown Brooklyn District# in the R6B and C6-4

(R10 equivalent) Districts within the areas shown on the following Map 6:

Map 6 - [date of adoption]



[PROPOSED MAP]

Mandatory Inclusionary Housing area see Section 23-154(d)(3) Area 1 [date of adoption] - MIH Program Option 1 and Option 2

Portion of Community District 2, Brooklyn

* * *

L.U. NO. 732 40 Wooster Street

MANHATTAN CB - 2

C 160349 ZSM

Application submitted by 40 Wooster Restoration, LLC pursuant to Sections 197-c and 201 of the New York City Charter for the grant of a special permit pursuant to Section 74-711 of the Zoning Resolution of the City of New York to modify the use regulations of Section 42-10 to allow residential uses (Use Group 2 uses) on portions of the cellar and ground floor, the 2nd - 6th floors and the proposed 1-story penthouse, and the use regulations of Section 42-14(D)(2)(b) to allow retail uses (Use Group 6 uses) on portions of the ground floor and cellar of an existing 6-story building, on property located at 40 Wooster Street (Block 475, Lot 34), in an M1-5B District.

L.U. NOS. 716 AND 717 ARE RELATED

L.U. No. 716

The public hearing on this item was held on July 27, 2017 and <u>closed</u>. It was laid over by the Subcommittee on Zoning and Franchises 462 BROADWAY

MANHATTAN CB - 2

C 170192 ZSM

C 170193 ZSM

Application submitted by 462BDWY LAND, L.P. pursuant to Sections 197-c and 201 of the New York City Charter for the grant of a special permit pursuant to Section 74-781 of the Zoning Resolution to modify the use regulations of Section 42-14(D)(2)(b) to allow Use Group 6 (retail uses) on portions of the ground floor and cellar of an existing 6-story building on property located at 462 Broadway (Block 473, Lot 1), in an M1-5B District, within the SOHO Cast-Iron Historic District.

L.U. No. 717

The public hearing on this item was held on July 27, 2017 and <u>closed</u>. It was laid over by the Subcommittee on Zoning and Franchises

462 BROADWAY

MANHATTAN CB - 2

Application submitted by 462BDWY LAND, L.P. pursuant to Sections 197-c and 201 of the New York City Charter for the grant of a special permit pursuant to Section 74-922 of the Zoning Resolution to allow large retail establishments (Use Group 6 and/or

10A uses) with no limitation on floor area per establishment on portions of the cellar, ground floor, 2nd floor and 3rd floor of an existing 6-story building on property located at 462 Broadway (Block 473, Lot 1), in an M1-5B District, within the soho Cast-Iron Historic District.

<u>L.U. NOS. 718 AND 719 ARE RELATED</u> L.U. NO. 718

The public hearing on this item was held on July 27, 2017 and <u>closed</u>. It was laid over by the Subcommittee on Zoning and Franchises

EBENEZER PLAZA

BROOKLYN CB - 16

C 170189 ZMK

Application submitted by Brownsville Linden Plaza LLC pursuant to Sections 197-c and 201 of the New York City Charter for the amendment of the Zoning Map, Section No. 17d:

- changing from an M1-1 District to an R7A District property bounded by New Lots Avenue, Powell Street, a line 150 feet northerly of Hegeman Avenue, Sackman Street, a line 100 feet northerly of Hegeman Avenue, Christopher Avenue, Hegeman Avenue, and Mother Gaston Boulevard;
- 2. changing from an M1-1 District to an R7D District property bounded by a line 100 feet northerly of Hegeman Avenue, Sackman Street, a line 150 feet northerly of Hegeman Avenue, Powell Street, Hegeman Avenue, and Christopher Avenue;
- 3. establishing within a proposed R7A District a C2-4 District bounded by New Lots Avenue, Powell Street, a line 150 feet northerly of Hegeman Avenue, Sackman Street, a line 100 feet northerly of Hegeman Avenue, Christopher Avenue, Hegeman Avenue, and Mother Gaston Boulevard; and
- 4. establishing within a proposed R7D District a C2-4 District bounded by a line 100 feet northerly of Hegeman Avenue, Sackman Street, a line 150 feet northerly of Hegeman Avenue, Powell Street, Hegeman Avenue, and Christopher Avenue.

The public hearing on this item was held on July 27, 2017 and <u>closed</u>. It was laid over by the Subcommittee on Zoning and Franchises EBENEZER PLAZA

BROOKLYN CB - 16

N 170190 ZRK

Application submitted by Brownsville Linden Plaza, LLC, pursuant to Section 201 of the New York City Charter, for an amendment of the Zoning Resolution of the City of New York, modifying Appendix F for the purpose of establishing a Mandatory Inclusionary Housing area.

Matter <u>underlined</u> is new, to be added; Matter struck out is to be deleted; Matter within # # is defined in Section 12-10; * * indicates where unchanged text appears in the Zoning Resolution

* * *

APPENDIX F Inclusionary Housing Designated Areas and Mandatory Housing Designated Areas

* * *

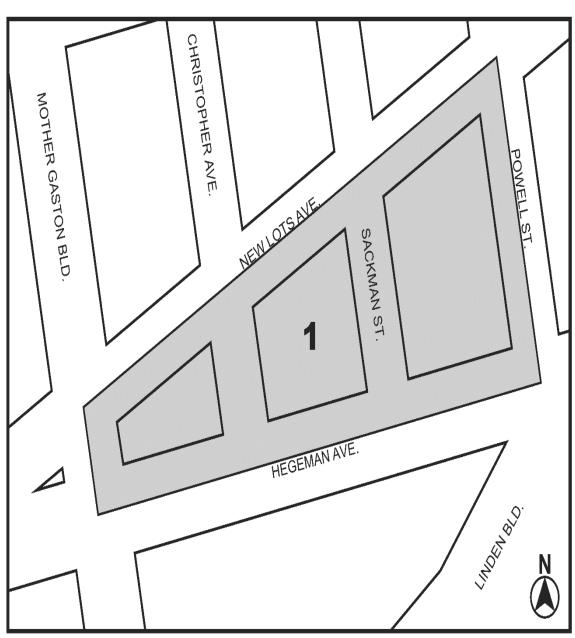
Brooklyn Community District 16

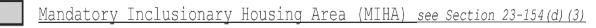
Brooklyn

* * *

In the R7A and R7D Districts within the area shown on the following Map 2: Map 2 – [date of adoption]

[PROPOSED MAP]





1 Area 1 - [date of adoption] MIH Program Option 1 and Option 2

Portion of Community District 16, Brooklyn

* * *

The public hearing on this item was held on July 27, 2017 and <u>closed</u>. It was laid over by the Subcommittee on Zoning and Franchises **34TH STREET HELIPORT**

MANHATTAN CB - 6

C 170158 ZSM

Application submitted by the NYC Department of Small Business Services and the NYC Economic Development Corporation pursuant to Sections 197-c and 201 of the New York City Charter for the grant of a special permit pursuant to Section 74-66 of the Zoning Resolution to allow a heliport on property generally located between the U.S. Pierhead Line of the East River and the north-bound service road of the Franklin D. Roosevelt Drive, south of East 34th Street, (Block 962, part of Lot 50) in an M2-3 District.

L.U. Nos. 721 THROUGH 726 ARE RELATED L.U. No. 721

The public hearing on this item was held on July 27, 2017 and <u>closed</u>. It was laid over by the Subcommittee on Zoning and Franchises

DOWNTOWN FAR ROCKAWAY DEVELOPMENT PLAN QUEENS CB - 14 C 170243(A) ZMQ

Application submitted by NYC Economic Development Corporation pursuant to Section 197-c and 201 of the New York City Charter and proposed for modification pursuant to Section 2-06(c)(1) of the Uniform Land Use Review Procedure for an amendment of the Zoning Map, Section Nos. 25b and 31a:

- 1. eliminating from within an existing R3X District a C1-2 District bounded by a line perpendicular to the northeasterly street line of Nameoke Street distant 150 feet southeasterly (as measured along the street line) from the point of intersection of the northeasterly street line of Nameoke Street and the southeasterly street line of Central Avenue, a line 150 feet southeasterly of Central Avenue, and Nameoke Street;
- 2. eliminating from within an existing R5 District a C1-2 District bounded by:

- a. Dix Avenue, Redfern Avenue, Mott Avenue, Beach 22nd Street, a line 200 feet southwesterly of Mott Avenue, a line 200 feet southerly of Mott Avenue, and a line 200 feet westerly of Beach Channel Drive and its southerly prolongation; and
- b. a line midway between Augustina Avenue and Central Avenue, Neilson Street and its northwesterly centerline prolongation, a line 150 feet southeasterly of Central Avenue, a line perpendicular to the northeasterly street line of Nameoke Street distant 150 feet southeasterly (as measured along the street line) from the point of intersection of the northeasterly street line of Nameoke Street and the southeasterly street line of Central Avenue, and Nameoke Avenue and its southeasterly centerline prolongation;
- 3. eliminating from within an existing R5 District a C2-2 District bounded by Mott Avenue, Beach 18th Street, a line 200 feet northeasterly of Mott Avenue, a line 100 feet southwesterly of Nameoke Street, Cornaga Avenue, Mott Avenue, Gateway Boulevard, a line 100 feet southwesterly of Mott Avenue, a line 100 feet southeasterly of Cornaga Avenue, Beach 19th Street, Cornaga Avenue, and a line midway between Beach 20th Street and Beach 19th Street;
- changing from a C4-2 District to an R5 District property bounded by a line 100 feet southerly of Cornaga Avenue, the southerly centerline prolongation of Beach 19th Street, a line 200 feet southerly of Cornaga Avenue, and the southerly centerline prolongation of Beach 21st Street;
- 5. changing from an R5 District to an R6 District property bounded by
 - a line 150 feet southerly of Dix Avenue, Beach Channel Drive, a line 115 feet southerly of Dix Avenue, Redfern Avenue, Mott Avenue, Beach 22nd Street, a line 200 feet southwesterly of Mott Avenue, a line 200 feet southerly of Mott Avenue, and a line 200 feet westerly of Beach Channel Drive and its southerly prolongation;
 - b. Augustina Avenue, Neilson Street and its northwesterly centerline prolongation, the southwesterly prolongation of a line 200 feet southeasterly of Central Avenue, a line perpendicular to the northeasterly street line of Nameoke Street distant 150 feet southeasterly (as measured along the street line) from the point of intersection of the northeasterly street line of Nameoke Street and the southeasterly street line of Central Avenue, Nameoke Avenue and its southeasterly centerline prolongation;

- c. Mott Avenue, Beach 18th Street, a line 200 feet northeasterly of Mott Avenue, a line 100 feet southwesterly of Nameoke Street, Cornaga Avenue, the southeasterly centerline prolongation of Nameoke Street, a line 125 feet northeasterly of Mott Avenue, Gateway Boulevard, Mott Avenue, a line 110 feet northwesterly of Caffrey Avenue, a line 100 feet southwesterly of Mott Avenue, Gateway Boulevard, a line 150 feet southwesterly of Mott Avenue, a line 100 feet southeasterly of Cornaga Avenue, Beach 19th Street, a line 100 feet southerly of Cornaga Avenue, the southerly centerline prolongation of Beach 19th Street, Cornaga Avenue, and a line midway between Beach 20th Street and Beach 19th Street; and
- d. a line perpendicular to the easterly street line of Beach 22nd Street distant 100 feet southerly (as measured along the street line) from the point of intersection of the easterly street line of Beach 22nd Street and the southeasterly street line of Beach 22nd Street, a line midway between Beach 22nd Street and Beach 21st Street, Cornaga Avenue, and a line 100 feet easterly of Beach 22nd Street; and
- 6. changing from a C4-2 District to an R6 District property bounded by Mott Avenue, Central Avenue, Bayport Place, a line 150 feet southeasterly of Central Avenue, Foam Place, Beach 18th Street, Mott Avenue, a line midway between Beach 20th Street and Beach 19th Street, Cornaga Avenue, the southerly centerline prolongation of Beach 19th Street, a line 100 feet southerly of Cornaga Avenue, and Beach 21st Street and its southerly centerline prolongation;
- 7. changing from a C8-1 District to an R6 District property bounded by
 - a. Central Avenue, the southeasterly centerline prolongation of Nameoke Avenue, Nameoke Street, a line 150 feet southeasterly of Central Avenue, and Bayport Place; and
 - b. Beach 22nd Street, Mott Avenue, Beach 21st Street, Cornaga Avenue, a line midway between Beach 22nd Street and Beach 21st Street, and a line perpendicular to the easterly street line of Beach 22nd Street distant 100 feet southerly (as measured along the street line) from the point of intersection of the easterly street line of Beach 22nd Street and the southeasterly street line of Beach 22nd Street;

- 8. changing from an M1-1 District to an R6 District property bounded by Redfern Avenue, a line 150 feet northeasterly of Nameoke Avenue, Brunswick Avenue, and Nameoke Avenue;
- 9. changing from a C4-2 District to an R7-1 District property bounded by the centerline of the Long Island Rail Road Right-Of-Way (Far Rockaway Branch), Bayport Place and its northwesterly centerline prolongation, Central Avenue, and Mott Avenue;
- 10. changing from a C8-1 District to an R7-1 District property bounded by Redfern Avenue, Nameoke Avenue, Central Avenue, Bayport Place and its northwesterly centerline prolongation, the centerline of the Long Island Rail Road Right-Of-Way (Far Rockaway Branch), and Mott Avenue;
- 11. establishing within an existing R5 District a C2-4 District bounded by Dix Avenue, a line 50 feet easterly of Beach Channel Drive, a line 115 feet southerly of Dix Avenue, Beach Channel Drive, a line 150 feet southerly of Dix Avenue, and a line 200 feet westerly of Beach Channel Drive;
- establishing within a proposed R5 District a C2-4 District bounded by a line 100 feet southerly of Cornaga Avenue, the southerly centerline prolongation of Beach 19th Street, a line 200 feet southerly of Cornaga Avenue, the southerly centerline prolongation of Beach 21st Street;
- 13. establishing within a proposed R6 District a C2-4 District bounded by:
 - a line 150 feet southerly of Dix Avenue, Beach Channel Drive, a line 115 a. feet southerly of Dix Avenue, Redfern Avenue, Mott Avenue, Central Avenue, Nameoke Avenue, Augustina Avenue, the northwesterly centerline prolongation of Neilson Street, Central Avenue, Nameoke Street, a line 150 feet southeasterly of Central Avenue, Foam Place, Beach 18th Street, a line 200 feet northeasterly of Mott Avenue, a line 100 feet southwesterly of Nameoke Street, Cornaga Avenue, Mott Avenue, Gateway Boulevard, a line 100 feet southwesterly of Mott Avenue, a line 100 feet southeasterly of Cornaga Avenue, Beach 19th Street, a line 100 feet southerly of Cornaga Avenue, the southerly centerline prolongation of Beach 21st Street, Cornaga feet₁₃ easterly of Beach 22nd Street, a a line 100 Avenue,

line perpendicular to the easterly street line of Beach 22nd Street distant 100 feet southerly (as measured along the street line) from the point of intersection of the easterly

street line of Beach 22nd Street and the southeasterly street line of Beach 22nd Street, Beach 22nd Street, a line 200 feet southwesterly of Mott Avenue, a line 200 feet southerly of Mott Avenue, and a line 200 feet westerly of Beach Channel Drive and its southerly prolongation;

- b. Redfern Avenue, a line 150 feet northeasterly of Nameoke Avenue, a line 125 feet southeasterly of Redfern Avenue, and Nameoke Avenue; and
- c. a line 75 feet northwesterly of Brunswick Avenue, a line 150 feet northeasterly of Nameoke Avenue, Brunswick Avenue, and Nameoke Avenue;
- 14. establishing within a proposed R7-1 District a C2-4 District bounded by Redfern Avenue, Nameoke Avenue, Central Avenue, and Mott Avenue; and
- 15. establishing a Special Downtown Far Rockaway District bounded by Dix Avenue, a line 50 feet easterly of Beach Channel Drive, a line 115 feet southerly of Dix Avenue, Redfern Avenue, a line 150 feet northeasterly of Nameoke Avenue, Brunswick Avenue, Nameoke Avenue, Augustina Avenue, Neilson Avenue and its northwesterly centerline prolongation, a line 200 feet southeasterly of Central Avenue, a line perpendicular to the northeasterly street line of Nameoke Street distant 150 feet southeasterly (as measured along the street line) from the point of intersection of the northeasterly street line of Nameoke Street and the southeasterly street line of Central Avenue, Nameoke Street, a line150 feet southeasterly of Central Avenue, Foam Place, Beach 18th Street, a line 200 feet northeasterly of Mott Avenue, a line 100 feet southwesterly of Nameoke Street, Cornaga Avenue, the southeasterly centerline prolongation of Nameoke Street, a line 125 feet northeasterly of Mott Avenue, Gateway Boulevard, Mott Avenue, a line 110 feet northwesterly of Caffrey Avenue, a line 100 feet southwesterly of Mott Avenue, Gateway Boulevard, a line 150 feet southwesterly of Mott Avenue, a line 100 feet southeasterly of Cornaga Avenue, Beach 19th Street, a line 100 feet southerly of Cornaga Avenue, the southerly centerline prolongation of Beach 19th Street, a line 200 feet southerly of Cornaga Avenue, the southerly centerline prolongation of Beach 21st Street, Cornaga Avenue, a line 100 feet easterly of Beach 22nd Street, a line perpendicular to the easterly street line of Beach 22nd Street distant 100 feet southerly (as

measured along the street line) from the point of intersection of the easterly street line of Beach 22nd Street and the southeasterly street line of Beach 22nd Street, Beach

22nd Street, a line 200 feet southwesterly of Mott Avenue, a line 200 feet southerly of Mott Avenue, and a line 200 feet westerly of Beach Channel Drive and its southerly prolongation.

L.U. No. 722

The public hearing on this item was held on July 27, 2017 and <u>closed</u>. It was laid over by the Subcommittee on Zoning and Franchises

DOWNTOWN FAR ROCKAWAY DEVELOPMENT PLAN QUEENS CB - 14 N 170244(A) ZRQ

Application submitted by the New York City Economic Development Corporation pursuant to Section 201 of the New York City Charter, for an amendment of the Zoning Resolution of the City of New York, relating to Article XIII, Chapter 6 (Special Far Rockaway District) to establish the Special Downtown Far Rockaway District and establish a Mandatory Inclusionary Housing area.

L.U. No.723

The public hearing on this item was held on July 27, 2017 and <u>closed</u>. It was laid over by the Subcommittee on Zoning and Franchises

DOWNTOWN FAR ROCKAWAY DEVELOPMENT PLAN QUEENS CB - 14 N 170245 HGQ

Designation of the Downtown Far Rockaway Urban Renewal Area, (Block 15529, Lots 9 and 10; and Block 15537, Lots p/o 1, 5, p/o 40, 46, 50, 51, 53, 54, 55, 56, 57, 58, 59, 60, 63, 65, 71, 79, 89, 92, 94, 99, 100, 112, 128, and 130) as an area appropriate for urban renewal, pursuant to Section 504 of Article 15 of the General Municipal (Urban Renewal) Law of New York State.

The public hearing on this item was held on July 27, 2017 and <u>closed</u>. It was laid over by the Subcommittee on Zoning and Franchises

DOWNTOWN FAR ROCKAWAY DEVELOPMENT PLAN QUEENS CB - 14 C 170246 HUQ

Application submitted by the Department of Housing Preservation and Development (HPD), pursuant to Section 505 of Article 15 of the General Municipal (Urban Renewal) Law of New York State and Section 197-c of the New York City Charter, for the Downtown Far Rockaway Urban Renewal Plan, for the Downtown Far Rockaway Urban Renewal Area.

L.U. No.725

The public hearing on this item was held on July 27, 2017 and <u>closed</u>. It was laid over by the Subcommittee on Zoning and Franchises

DOWNTOWN FAR ROCKAWAY DEVELOPMENT PLAN QUEENS CB - 14 C 170247 HDQ

Application, submitted by the Department of Housing Preservation and Development (HPD), pursuant to Section 197-c of the New York City Charter, for the disposition of City-owned property (Block 15529, Lots 9 and 10; and Block 15537, Lots p/o 1, 5, p/o 40, 46, 50, 51, 53, 54, 55, 56, 57, 58, 59, 60, 63, 65, 71, 79, 89, 92, 94, 99, 100, 112, 128, and 130), within the Downtown Far Rockaway Urban Renewal Area.

L.U. No.726

The public hearing on this item was held on July 27, 2017 and <u>closed</u>. It was laid over by the Subcommittee on Zoning and Franchises

DOWNTOWN FAR ROCKAWAY DEVELOPMENT PLAN QUEENS CB - 14 C 170248 PPQ

Application submitted by the New York City Department of Citywide Administrative Services (DCAS), pursuant to Section 197-c of New York City Charter, for the disposition of two city-owned properties located on Beach 21st Street, south of Mott Avenue (Block 15705, Lots 59 and 69) and on the northwest corner of Augustina and Nameoke avenues (Block 15534, Lot 70),₁₆pursuant to zoning.

SUBCOMMITTEE ON PLANNING, DISPOSITIONS AND CONCESSIONS

The Subcommittee on Planning, Dispositions and Concessions will hold a public hearing on the following matters in the Council Committee Room, 16th Floor, 250 Broadway, New York City, New York 10007, commencing at 1:00 P.M., Monday, August 21, 2017:

L.U. No. 728 **POLYCLINIC APARTMENTS**

MANHATTAN CB - 4

Application submitted by the New York City Department of Housing Preservation and Development pursuant to Article XI of the Private Housing Finance Law for approval of a new real property tax exemption for property located at Block 1041, Lots 6 and 11, Borough of Manhattan, Community District 4, Council District 3.

L.U. NOS. 733 THROUGH 736 ARE RELATED L.U. No. 733 **126TH STREET BUS DEPOT**

MANHATTAN CB - 11

Application submitted by the New York City Economic Development Corporation pursuant to Sections 197-c and 201 of the New York City Charter for an amendment of the Zoning Map, Section No. 6b, changing from an M1-2 District to an C6-3 District property bounded by East 127th Street, First Avenue, East 126th Street, and Second Avenue.

20185031 HAM

C 170275 ZMM

L.U. No. 734 126th Street Bus Depot

MANHATTAN CB - 11

N 170276 ZRM

Application submitted by the New York City Economic Development Corporation, pursuant to Section 201 of the New York City Charter, for an amendment of the Zoning Resolution of the City of New York, modifying Appendix F, for the purpose of establishing a Mandatory Inclusionary Housing area.

Matter <u>underlined</u> is new, to be added; Matter struck out is to be deleted; Matter within # # is defined in Section 12-10; * * * indicates where unchanged text appears in the Zoning Resolution

* * *

APPENDIX F

Inclusionary Housing Designated Areas and Mandatory Inclusionary Housing Areas

MANHATTAN

* * *

* * *

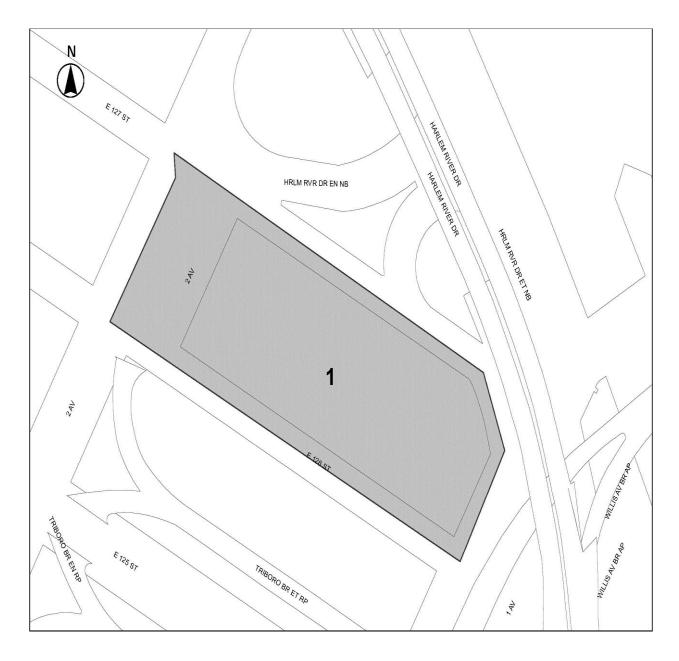
Manhattan Community District 11

* * *

In the C6-3 District within the area shown on the following Map 2:

<u>Map 2</u>. (date of adoption)

[PROPOSED MAP]



Mandatory Inclusionary Housing areasee Section 23-154(d)(3)Area 1 (date of adoption) — MIH Program Option 1 and Option 2

Portion of Community District 11, Manhattan

* * *

L.U. NO. 735 126th Street Bus Depot

MANHATTAN CB - 11

C 170093 MMM

Application, submitted by The New York City Economic Development Corporation pursuant to Sections 197-c and 199 of the New York City Charter and Section 5-430 et seq. of the New York City Administrative Code for an amendment to the City Map involving:

- the elimination, discontinuance and closing of a portion of Second Avenue between East 126th Street and East 127th Street;
- the delineation of a sidewalk easement;
- the adjustment of grades and block dimensions necessitated thereby;

including authorization for any acquisition or disposition of real property related thereto in Community District 11, Borough of Manhattan, in accordance with Map No. 30251 dated February 17, 2017 and signed by the Borough President.

L.U. NO. 736 126th Street Bus Depot

MANHATTAN CB - 11

C 170278 PPM

C 170304 HAK

Application submitted by the Department of Citywide Administrative Services (DCAS,) pursuant to Section 197-c of the New York City Charter, for the disposition of one city-owned property located at 2460 Second Avenue (Block 1803, Lot 1), pursuant to zoning.

L.U. No. 737 1618 Fulton Street

BROOKLYN CB - 3

Application submitted by the Department of Housing Preservation and Development (HPD):

1) pursuant to Article 16 of the General Municipal Law of New York State for:

- a) the designation of properties located at 1616 Fulton Street (Block 1699, Lot 35), Site 17F, 1624 Fulton Street (Block 1699, Lot 39), Site 17G, and 20R Troy Avenue (Block 1699, Lot 43), Site 17G of the Fulton Park Urban Renewal Area, as an Urban Development Action Area; and
- b) an Urban Development Action Area Project for such area; and
- pursuant to Section 197-c of the New York City Charter for the disposition of 1616 Fulton Street (Block 1699, Lot 35), Site 17F, 1624 Fulton Street (Block 1699, Lot 39), Site 17G, and 20R Troy Avenue (Block 1699, Lot 43), Site 17G of the Fulton Park Urban Renewal Area to a developer to be selected by HPD;

to facilitate the construction of an 11-story mixed use building with approximately 96 dwelling units and ground floor commercial space.

L.U. No. 738 Caton Flats

BROOKLYN CB - 14

20185040 HAK

Application submitted by the New York City Department of Housing Preservation and Development for approval of a real property tax exemption pursuant to Section 577 of Article XI of the Private Housing Finance Law for property located at Block 5063, Lot 58, Borough of Brooklyn, Community District 14, Council District 40.

L.U. No. 742

SMALL HOMES REHAB-NYCHA

SOUTHEASTERN QUEENS VACANT HOMES – CLUSTER II, TPT BROOKLYN CB - 3 20185048 HAK

Application submitted by the New York City Department of Housing Preservation and Development for approval of an amendment to a previously approved urban development action project and approval of a new real property tax exemption pursuant to Article 16 of the General Municipal Law for property located at Block 1788, Lot 53, in Community District 3, Council District 36.

SUBCOMMITTEE ON LANDMARKS, PUBLIC SITING AND MARITIME USES

The Subcommittee on Landmarks, Public Siting and Maritime Uses will hold a public hearing on the following matter in the **Committee Room, City Hall,** New York City, New York 10007, commencing at **10:30 A.M., Tuesday, August 22, 2017:**

L.U. No. 727

The public hearing on this item was held on July 27, 2017 and <u>closed</u>. It was laid over by the Subcommittee on Landmarks, Public Siting & Maritime Uses MANHATTAN DISTRICT 11 GARAGE AND LOT CLEANING UNIT

MANHATTAN CB - 11

Application submitted by Department of Sanitation, the Department of Housing Preservation and Development and Department of Citywide Administrative Services pursuant to Section 197-c of the New York City Charter, for the site selection acquisition of property located at 207/217 East 127th Street (Block 1792, Lots 5 and part of 28) to facilitate the relocation of Department of Sanitation Manhattan 11 District Garage and Lot Cleaning Unit Headquarters.

LAND USE COMMITTEE

The Land Use Committee will hold a meeting in the **Committee Room, City Hall,** New York City, New York 10007, commencing at **11:00 A.M. on Tuesday, August 22, 2017**, to consider all items reported out of the Subcommittees at the meetings held Thursday, July 27, 2017 and Monday, August 21, 2017, and conduct such other business as may be necessary.

C 170269 PCM