

# **COUNCIL OF THE CITY OF NEW YORK**

# CALENDAR OF THE LAND USE COMMITTEE FOR THE WEEK OF OCTOBER 31, 2016 - NOVEMBER 4, 2016

DAVID G. GREENFIELD, Chair, Land Use Committee

DONOVAN J. RICHARDS, Chair, Subcommittee on Zoning and Franchises

**PETER KOO**, *Chair*, Subcommittee on Landmarks, Public Siting and Maritime Uses

**INEZ DICKENS**, *Chair*, Subcommittee on Planning, Dispositions and Concessions

http://legistar.council.nyc.gov/Calendar.aspx

#### SUBCOMMITTEE ON ZONING AND FRANCHISES

The Subcommittee on Zoning and Franchises will hold a public hearing on the following matters in the **Council Chambers, City Hall,** New York City, New York 10007, commencing at **9:30 A.M., Tuesday, November 1, 2016:** 

# L.U. NOS. 472, 473, AND 474 ARE RELATED

The public hearing on these items was held and <u>closed</u> on October 5, 2016 These items were laid over by the Subcommittee on Zoning and Franchises

### L.U. No. 472

# 141 WILLOUGHBY STREET REZONINGBROOKLYN - CB 2C 160030 ZMK

Application submitted by 385 Gold Property Investors IIA, LLC pursuant to Sections 197-c and 201 of the New York City Charter for an amendment of the Zoning Map, Section No. 16c:

- changing from a C6-1 District to a C6-6 District property bounded by Willoughby Street, Gold Street, a line 200 feet northerly of Willoughby Street, and Flatbush Avenue Extension; and
- 2. changing from a C6-4 District to a C6-6 District property bounded by Gold Street and its northerly centerline prolongation, a line 320 feet northerly of Willoughby Street, Flatbush Avenue Extension, and a line 200 feet northerly of Willoughby Street.

# L.U. No. 473 141 Willoughby Street Rezoning BROOKLYN - CB 2

# C 160054 MMK

Application submitted by The New York City Department of Housing Preservation and Development and The New York City Economic Development Corporation, LLC pursuant to Sections 197-c and 199 of the New York City Charter, and Section 5-430 *et* 

*seq.* of the New York City Administrative Code for an amendment to the City Map involving:

- the elimination, discontinuance and closing of a portion of Flatbush Avenue Extension at its intersection with Gold Street; and
- the adjustment of grades and block dimensions necessitated thereby;

including authorization for any acquisition or disposition of real property related thereto, in accordance with Map Nos. X-2745 and X-2746 dated April 1, 2016 and signed by the Borough President.

### L.U. NO. 474 141 WILLOUGHBY STREET REZONING BROOKLYN - CB 2 N 160029 ZRK

Application for an amendment to the Zoning Resolution submitted by 385 Gold Property Investors IIA, LLC, modifying X, Chapter 1 (Special Downtown Brooklyn District) to add a C6-6 District and update its bulk and envelope regulations, and modifying Appendix F (Inclusionary Housing Designated Areas) to add a Mandatory Inclusionary Housing Area to the proposed project area in the Borough of Brooklyn, Community District 2.

Matter in <u>underline</u> is new, to be added;
Matter in strikeout is to be deleted;
Matter within # # is defined in Section 12-10;
\* \* indicates where unchanged text appears in the Zoning Resolution

#### ARTICLE X: SPECIAL PURPOSE DISTRICTS

Chapter 1 Special Downtown Brooklyn District

\* \* \*

#### 101-20 SPECIAL BULK REGULATIONS

#### **101-21 Special Floor Area and Lot Coverage Regulations** R7-1 C6-1 C6-4.5 C6-6

\* \* \*

#### (d) In C6-6 Districts

In C6-6 Districts, the maximum permitted #floor area ratio# for #commercial# or #community facility uses# shall be 18.0.

\* \* \*

#### 101-222 Standard height and setback regulations

C2-4/R7-1 C6-1 C6-4.5<u>C6-6</u>

In the districts indicated, except C6-1A Districts, a #building or other structure# shall not exceed the applicable maximum #building# height set forth in the table in this Section. Furthermore, any portion of a #building or other structure# that exceeds the applicable maximum base height shall be set back at least 10 feet from a #wide street line# and at least 15 feet from a #narrow street line#.

#### MAXIMUM BASE HEIGHTS AND MAXIMUM BUILDING HEIGHTS IN C2-4/R7-1, C6-1, AND C6-4.5 AND C6-6 DISTRICTS

|                    | Maximum Base Height                         |   | Maximum #Building#<br>Height                |  |
|--------------------|---|---|---|--|
| District           | Beyond 100<br>feet<br>of a #wide<br>street# | Within 100<br>feet of a<br>#wide<br>street# | Beyond 100<br>feet of a<br>#wide<br>street# | Within 100<br>feet of a<br>#wide street# |
| * * *              | * * *                                       | * * *                                       | * * *                                       | * * *                                    |
| C6-4.5 <u>C6-6</u> | 125   | 150   | 250   | 250                                      |

#### 101-223 Tower regulations

C5-4 C6-1 C6-4 <u>C6-6</u>

In the districts indicated, except C6-1A Districts, the provisions of this Section shall apply as an alternative to the provision of Section 101-222 (Standard height and setback regulations).

\* \* \*

(b) Setback requirements for #commercial# or #community facility# towers

For #buildings# that contain #commercial# or #community facility floor area# above a height of 85 feet, a setback is required for all portions of such #buildings# that exceed a height of 85 feet.

For #zoning lots# that do not exceed a #lot area# of 15,000 square feet, such portions of buildings# shall be set back at least 10 feet from a #wide street line# and at least 15 feet from a #narrow street line#. For #zoning lots# that exceed an area of 15,000 square feet, such portions shall be set back at least 20 feet from any #street line#.

However, setbacks shall not be required for any portion of a #building# fronting upon the south side of Willoughby Street between Gold Street and the Flatbush Avenue Extension, or upon that portion of the Flatbush Avenue Extension between Willoughby Street and DeKalb Avenue within 250 feet of Willoughby Street, <u>or for any #building# fronting upon the north side of Willoughby Street</u> <u>between Gold Street and the Flatbush Avenue Extension</u>, provided that this exemption shall not be applicable to portions of #buildings# above 85 feet that contain #residential floor area#.

#### (d) Maximum #building# height

In C6-1 Districts, the maximum height of a #building or other structure# shall be 495 feet. No height limit shall apply within a C5-4, or C6-4 or C6-6 District.

\* \* \*

#### 101-40 MANDATORY DISTRICT PLAN ELEMENTS

#### 101-41 Special Street Wall Location Regulations

Map 4 (Street Wall Continuity and Mandatory Sidewalk Widenings) in Appendix E of this Chapter specifies locations where the special #street wall# location regulations of

this Section apply. However, such regulations shall not apply along the #street# frontage of that portion of any #zoning lot# occupied by existing #buildings# to remain.

\* \* \*

#### (d) All other areas

On all other #streets# shown on Map 4, at least 70 percent of the #aggregate width of street walls# of any #building# shall be located within eight feet of the #street line# and extend to at least a height of 40 feet in R7-1 Districts mapped within C2-4 Districts and at least a height of 60 feet in all other districts, or the height of the #building#, whichever is less, except that on #corner lots#, no #street wall# shall be required within 100 feet of the intersection of two #street lines# where the interior angle formed by such intersecting #street lines# is 45 degrees or less. However, such regulations shall not apply to any #building# fronting upon the north side of Willoughby Street between Gold Street and the Flatbush Avenue Extension.

#### **APPENDIX F**

**BROOKLYN** 

**Inclusionary Housing Designated Areas and Mandatory Inclusionary Housing Areas** 

\* \* \* \* \* \*

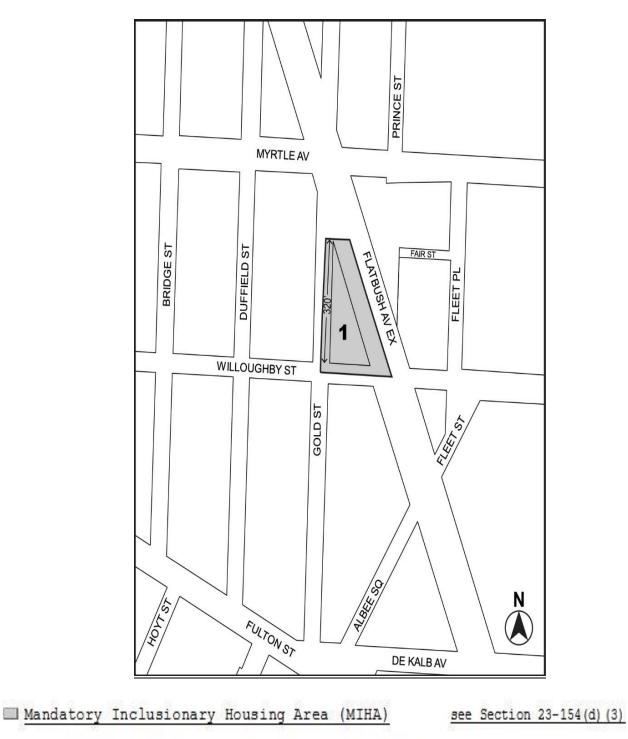
#### **Brooklyn Community District 2**

\* \* \*

#### In the R10 District within the area shown on the following Map 5:

Map 5 - (date of adoption)

#### [PROPOSED MAP]



Area 1 (date of adoption) - MIH Program Option 2

Portion of Community District 2, Brooklyn

### L.U. NO. 479 95 Horatio Street

MANHATTAN - CB 2

M 840260 (E) ZMM

Application submitted by 95-97 Horatio LLC for the modification of Restrictive Declaration D-93, which was previously approved in connection with an application for a Zoning Map amendment (C 840260 ZMM), to allow uses permitted by the underlying C6-2A District, except for nightclub uses, in the 4,700-sqaure-foot ground floor space located at 95 Horatio Street (Block 643, Lot 1), in a C6-2A District.

### L.U. NOS. 482, 483, 484, 485, 486, 487 AND 488 ARE RELATED

The public hearing on these items was held and <u>closed</u> on October 19, 2016 These items were laid over by the Subcommittee on Zoning and Franchises

# L.U. No. 482

#### LAMBERT HOUSES REDEVELOPMENT

### **BRONX - CB 6**

C 160285 ZMX

Application submitted by the New York City Department of Housing Preservation and Development and Phipps Houses pursuant to Sections 197-c and 201 of the New York City Charter for the amendment of the Zoning Map, Section No. 3d:

- 1. changing from an R7-1 District to an R8 District property bounded by:
  - a. a line 230 feet southeasterly of Vyse Avenue, East 180<sup>th</sup> Street, a line perpendicular to the northeasterly street line of East 180<sup>th</sup> Street distant 335 feet northwesterly (as measured along the streetline) from the point of intersection of the northeasterly street line of East 180<sup>th</sup> Street and the northwesterly street line of Boston Road, a line 100 feet northeasterly of East 180<sup>th</sup> Street, a line 280 feet

southeasterly of Boston Road, 100 feet southwesterly of East 180<sup>th</sup> Street, 100 feet southeasterly of Boston Road, a line 140 feet northeasterly of East 179<sup>th</sup> Street, Boston Road, East 179<sup>th</sup> Street, 100 feet northwesterly of Boston Road, and 120 feet southwesterly of East 180<sup>th</sup> Street; and

- b. Boston Road, East 179<sup>th</sup> Street, the easterly street line of former Bronx Street, East Tremont Avenue, and West Farms Road; and
- establishing within a proposed R8 District a C1-4 District bounded by a line 100 feet northwesterly of Boston Road, Bronx Park South, Boston Road, and East 179<sup>th</sup> Street.

# L.U. NO. 483 LAMBERT HOUSES REDEVELOPMENT

# **BRONX - CB 6**

#### C 160286 HAX

Application submitted by the New York City Department of Housing Preservation and Development (HPD) and Phipps Houses.

- 1) Pursuant to Article 16 of the General Municipal Law of New York State for:
  - a) The designation of property located at Boston Road (Block 3139, Lot 50), as an Urban Development Action Area; and
  - b) an Urban Development Action Area Project for such area; and
- 2) pursuant to Section 197-c of the New York City Charter for the disposition of such property to a developer to be selected by HPD;

to facilitate a mixed use development containing approximately 1,665 affordable residential units, approximately 86,608 square feet of retail space and approximately 110 accessory parking spaces in Community District 6.

# L.U. NO. 484 LAMBERT HOUSES REDEVELOPMENT

# BRONX - CB 6

#### N 160288 ZRX

Application submitted by the Department of Housing Preservation and Development and Phipps Houses, pursuant to Section 201 of the New York City Charter, for an amendment of the Zoning Resolution of the City of New York, modifying Article VII, Chapter 8 relating to provisions for Location of Buildings, Distribution of Bulk and Open Space and Modification of Height and Setbacks in Community District 6.

Matter <u>underlined</u> is new, to be added; Matter in strikeout is to be deleted; Matter within # # is defined in Section 12-10; \* \* \* indicates where unchanged text appears in the Zoning Resolution

\* \* \*

#### Article VII: ADMINISTRATION Chapter 8 – Special Regulations Applying to Large-Scale Residential Developments

\* \* \*

#### 78-30 BULK REGULATIONS

#### 78-31

# Location of Buildings, Distribution of Bulk and Open Space and Modification of Height and Setbacks

(a) General provisions

For the purposes of this Section, the term "periphery" shall mean any #street line# bounding a #large-scale residential development# or any #lot line# abutting a #zoning lot# that is not part of the #large-scale residential development#. The term "wholly within" shall therefore mean any area of the #large-scale residential development# which is not within the area designated as "periphery." However, in R3-2 Districts, R4 Districts except R4A, R4-1 and R4B Districts, or R5 Districts except R5B Districts, the "periphery" shall also include all portions of a #large-scale residential development# within 100 feet of a peripheral #street line# or within 30 feet of any other peripheral #lot line#, except for portions directly opposite:

(1) an area of at least 1.5 acres in a #Residence District# that is either vacant or #land with minor improvements#; or

- (2) a #large-scale residential development developed# pursuant to the provisions of paragraph (b) of this Section; or
- (3) a #Commercial# or a #Manufacturing District#.

All #buildings or other structures# in the periphery of a #large-scale residential development# shall comply with the height and setback regulations of Article II, Chapter 3, except as otherwise provided in this Section.

Special provisions applying to #large-scale residential developments# in R3, R4 or R5 Districts are set forth in paragraphs (b) and (c) of this Section. The provisions of paragraph (b) shall apply to any #large-scale residential development# in R3-2 Districts, R4 Districts except R4A, R4-1 and R4B Districts, or R5 Districts except R5B Districts. The provisions of paragraph (c) shall apply only to #large-scale residential developments# in all R3, R4 or R5 Districts that utilize the bonus provisions of Section 78-32 through 78-35, inclusive.

(b) Alternate height and setback regulations for certain districts

In R3-2 Districts, R4 Districts except R4A, R4-1 and R4B Districts, or R5 Districts except R5B Districts, #buildings or other structures#, or portions thereof, "wholly within" a #large-scale residential development# may use the alternate height and setback regulations set forth in paragraphs (b)(1) through (b)(3) of this Section.

- (1) In R3-2 Districts, the height and setback regulations applicable to R4 Districts, except R4A and R4B Districts, may be used.
- (2) In R4 Districts, no portion of any #building or other structure#, including the apex of a roof, shall penetrate a plane 35 feet in height above the #base plane#.
- (3) In R5 Districts, no portion of any #building or other structure#, including the apex of a pitched roof, shall penetrate a plane 40 feet in height above the #base plane#.

(c) Alternate #floor area# and #open space# regulations in R3, R4 or R5 Districts

In #large-scale residential developments# that utilize the bonus provisions of this Chapter, the #floor area ratio# and the #open space ratio# controls set forth in the following table shall apply in lieu of the #floor area ratio# and #lot coverage# controls of Article II, Chapter 3.

| District | #Open Space Ratio# | #Floor Area Ratio# |  |
|----------|--------------------|--------------------|--|
| R3       | 150                | .50*               |  |
| R4       | 80                 | .75*               |  |
| R5       | 40                 | 1.25               |  |

\* The #floor area ratio# in the table may be increased by up to 20 percent provided that any such increase in #floor area# is located under a sloping roof which rises at least 3 1/2 inches in vertical distance per each foot of horizontal distance and the structural headroom of such #floor area# is between five and eight feet. Any such additional #floor area# under a sloped roof shall not be used to compute the #open space ratio#

- (d) Authorizations may be granted for #buildings# to be located, #bulk# and #open space# distributed, and height and setback modified, in accordance with the provisions of this Section.
- (e) In R9, R10, C1-8, C1-9, C2-7 or C2-8 Districts, or in C1 or C2 Districts mapped within R9 or R10 Districts, #floor area# bonuses for #public plazas# or #arcades# permitted in accordance with the applicable district regulations shall apply only to a #development# or #enlargement# with 25 percent or less of the total #floor area# of the #building# in #residential use#.
- (f) Alternate window to #lot line# regulations for a #zoning lot# directly adjoining a #public park#

In R7-1 and R8 Districts within a #large scale residential development# in Community District 6 in the Borough of the Bronx, the required minimum distance between a #legally required window# and a #lot line#, as set forth in Section 23-86 (Minimum Distance Between Legally Required Windows and Walls or Lot Lines), inclusive, shall not apply where a #legally required window# is fronting upon a #public park# with an area of at least one-half acre.

\* \* \*

# L.U. No. 485 LAMBERT HOUSES REDEVELOPMENT

### **BRONX - CB 6**

N 160289 ZRX

Application submitted by the NYC Department of Housing Preservation and Development and Phipps Houses pursuant to Section 201 of the New York City Charter, for an amendment of the Zoning Resolution of the City of New York, to establish a Mandatory Inclusionary Housing area, Borough of the Bronx, Community District 6.

Matter in <u>underline</u> is new, to be added;
Matter in strikeout is to be deleted;
Matter within # # is defined in Section 12-10;
\* \* indicates where unchanged text appears in the Zoning Resolution

\* \* \*

#### **APPENDIX F**

**Inclusionary Housing Designated Areas and Mandatory Inclusionary Housing Areas** 

\* \* \*

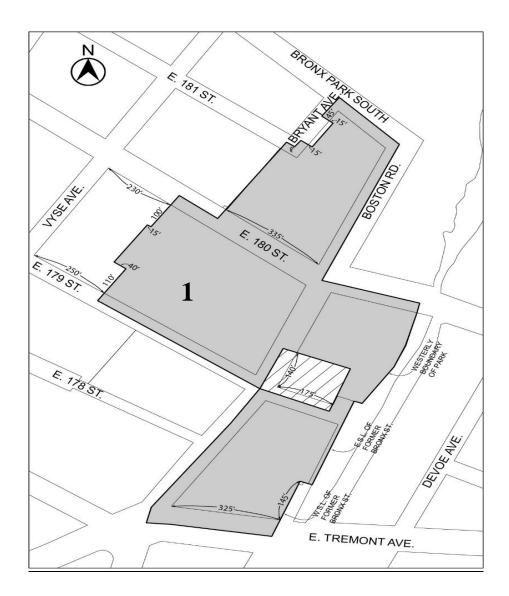
#### THE BRONX

In the <u>R7-1</u>, R7A, R7D, R7X, <u>R8</u>, R8A and R8X Districts within the areas shown on the following Maps 1, 2, 3, 4, and 5 and 6:

\* \* \*

Map 6 – [date of adoption]

#### [PROPOSED MAP]



Mandatory Inclusionary Housing area see Section 23-154(d)(3)
 Area 1 [date of adoption] — MIH Program Option 1
 Excluded area

#### Portion of Community District 6, The Bronx

# L.U. No. 486 LAMBERT HOUSES REDEVELOPMENT

# **BRONX - CB 6**

# C 160290 ZSX

Application submitted by the New York City Department of Housing Preservation and Development and Phipps Houses pursuant to Sections 197-c and 201 of the New York City Charter for the grant of a special permit to Section 78-312(d) of the Zoning Resolution to modify the height and setback requirements of Section 23-632 on the periphery of a large-scale residential development, in connection with a proposed mixed-use development within a proposed large-scale residential development, on property generally bounded by Bronx Park South, Boston Road, East 180<sup>th</sup> Street, the Bronx River, East Tremont Avenue, Boston Road, East 179<sup>th</sup> Street, a line approximately 170 feet southeasterly of Boston Road, a line approximately 240 feet southwesterly of East 180<sup>th</sup> Street, Boston Road, East 179<sup>th</sup> Street, a line approximately 230 feet southeasterly of Vyse Avenue, East 180<sup>th</sup> Street, the northwesterly street line of former Bryant Avenue, East 181<sup>st</sup> Street, and Bryant Avenue (Block 3132, Lot 1, Block 3138, Lot 1, Block 3139, Lots 1, 19 & 50, and Block 3140, Lot 7), in R7-1, R7-1/C1-4, R8, and R8/C1-4 Districts.

# L.U. NO. 487 LAMBERT HOUSES REDEVELOPMENT

# **BRONX - CB 6**

# C 160218 MMX

Application submitted by The New York City Department of Housing Preservation and Development and Phipps Houses, pursuant to Sections 197-c and 199 of the New York City Charter, and Section 5-430 *et seq.* of the New York City Administrative Code for an amendment to the City Map involving:

- the narrowing by elimination, discontinuance and closing of a portion of East Tremont Avenue from Boston Road to East Tremont Avenue; and
- the adjustment of grades and block dimensions necessitated thereby;

including authorization for any acquisition or disposition of real property related thereto, in The Borough of The Bronx, Community District 6, in accordance with Map No. 13137 dated April 27, 2016 and signed by the Borough President.

# L.U. No. 488 LAMBERT HOUSES REDEVELOPMENT

# **BRONX - CB 6**

# C 160307 ZSX

Application submitted by the New York City Department of Housing Preservation and Development and Phipps Houses pursuant to Sections 197-c and 201 of the New York City Charter for the grant of a special permit to Section 78-312(d) of the Zoning Resolution to modify the height and setback requirements of Section 23-632 on the periphery of a large-scale residential development, in connection with a proposed modification of an existing large-scale residential development, on property generally bounded by East 179<sup>th</sup> Street, Boston Road, Bryant Avenue, a line approximately 110 feet southwesterly of East Tremont Avenue, a line approximately 67 feet southeasterly of Bryant Avenue, a line approximately 80 feet southwesterly of East Tremont Avenue, a line approximately 140 feet southeasterly of Bryant Avenue, (Block 3005, Lot 65, Block 3130, Lots 20 & 100, Block 3131, Lot 20, and Block 3136, Lots 1, 20 & 101), in an R7-1 District.

# L.U. NOS. 495 AND 496 ARE RELATED

The public hearing on these items was held and <u>closed</u> on October 19, 2016 These items were laid over by the Subcommittee on

Zoning and Franchises

# L.U. No. 495

#### **CONCOURSE VILLAGE WEST REZONING**

**BRONX - CB 4** 

C 150312 ZMX

Application submitted by the Upper Manhattan Development Corporation, pursuant to Section 197-c and 201 of the New York City Charter for the amendment of the Zoning Map, Section No. 6a:

 changing from a C8-3 District to an R7D District property bounded by a line 100 feet northwesterly of Concourse Village West, East 156<sup>th</sup> Street, Concourse Village West, East 153<sup>rd</sup> Street, the centerline of the easterly portion of Grand Concourse, and a line 525 feet southwesterly of East 156<sup>th</sup> Street;

R8 District property bounded by the

centerline of the easterly portion of Grand Concourse, a line 450 feet southwesterly of East 156<sup>th</sup> Street, a line 100 feet northwesterly of Concourse Village West, and a line 525 feet southwesterly of East 156<sup>th</sup> Street; and

 establishing within the proposed R7D District a C1-4 District bounded by a line 100 feet northwesterly of Concourse Village West, East 156<sup>th</sup> Street, Concourse Village West, and a line 200 feet southwesterly of East 156<sup>th</sup> Street.

# L.U. NO. 496 CONCOURSE VILLAGE WEST REZONING

# **BRONX - CB 4**

# N 150313 ZRX

Application submitted by the Upper Manhattan Development Corporation pursuant to Sections 201 of the New York City Charter, for an amendment of the Zoning Resolution of the City of New York, to establish a Mandatory Inclusionary Housing area, Borough of the Bronx, Community District 4.

Matter in <u>underline</u> is new, to be added;
Matter in <del>strikeout</del> is to be deleted;
Matter within # # is defined in Section 12-10;
\* \* indicates where unchanged text appears in the Zoning Resolution

\* \* \*

APPENDIX F Inclusionary Housing Designated Areas and Mandatory Inclusionary Housing Areas

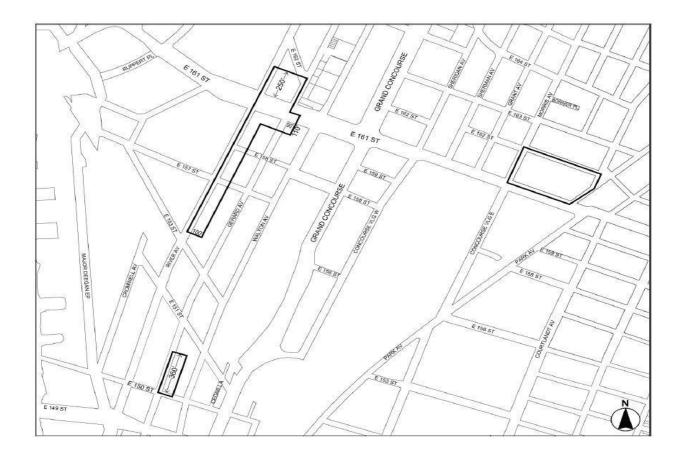
\* \* \*

# The Bronx Community District 4

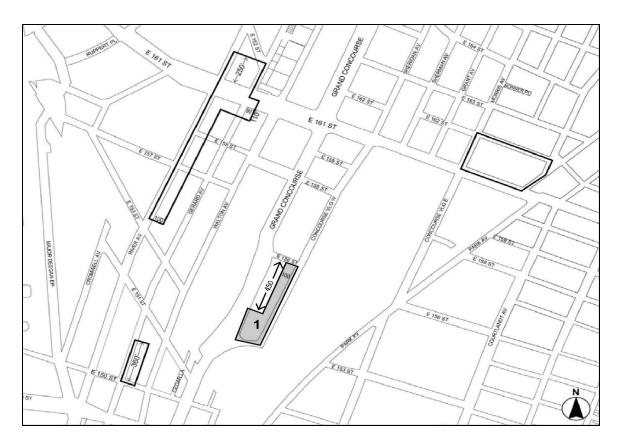
In portions of the #Special Grand Concourse Preservation District# and in the R7A, <u>R7D, R8, R8A</u> and R9D Districts within the areas shown on the following Map 1:

Map 1 – [date of adoption]

[EXISTING MAP]



[PROPOSED MAP]



Inclusionary Housing designated area Mandatory Inclusionary Housing area see Section 23-154(d) (3) Area 1 [date of adoption] — MIH Program Option 2

Portion of Community District 4, The Bronx

\* \* \*

#### L.U. NOS. 497, 498, 499 AND 500 ARE RELATED

The public hearing on these items was held and <u>closed</u> on October 19, 2016 These items were laid over by the Subcommittee on Zoning and Franchises

# L.U. No. 497

### **1932 BRYANT AVENUE**

#### **BRONX - CB 6**

C 160365 ZMX

Application submitted by Second Farms Neighborhood, HFDC pursuant to Sections 197-c and 201 of the New York City Charter for the grant of a special permit pursuant Zoning Map, Section No. 3d:

- 1. changing from an R7-1 District to an R8 District property bounded by Bryant Avenue, a line 80 feet southwesterly of East Tremont A venue, a line perpendicular to the southwesterly street line of East Tremont A venue distant 125 feet northwesterly (as measured along the street line) from the point of intersection of the southwesterly street line of East Tremont Avenue and the northwesterly street line of Boston Road, East Tremont Avenue, and Boston Road; and
- 2. establishing within the proposed R8 District a C2-4 District bounded by a line 100 feet northwesterly of Boston Road, a line 80 feet southwesterly of East Tremont Avenue, a line perpendicular to the southwesterly street line of East Tremont Avenue distant 125 feet northwesterly (as measured along the street line) from the point of intersection of the southwesterly street line of East Tremont A venue and the northwesterly street line of Boston Road, East Tremont A venue, Boston Road, and Bryant Avenue.

#### L.U. NO. 498 1932 BRYANT AVENUE

# **BRONX - CB 6**

#### N 160366 ZRX

Application submitted by the Second Farms Neighborhood HDFC, pursuant to Section 201 of the New York City Charter, for an amendment of the Zoning Resolution of the City of New York, modifying Appendix F for the purpose of establishing a Mandatory Inclusionary Housing area, Community District 6, Borough of the Bronx.

Matter in <u>underline</u> is new, to be added;
Matter in <del>strikeout</del> is to be deleted;
Matter within # # is defined in Section 12-10;
\* \* indicates where unchanged text appears in the Zoning Resolution

\* \* \*

#### APPENDIX F Inclusionary Housing Designated Areas and Mandatory Inclusionary Housing Areas

THE BRONX

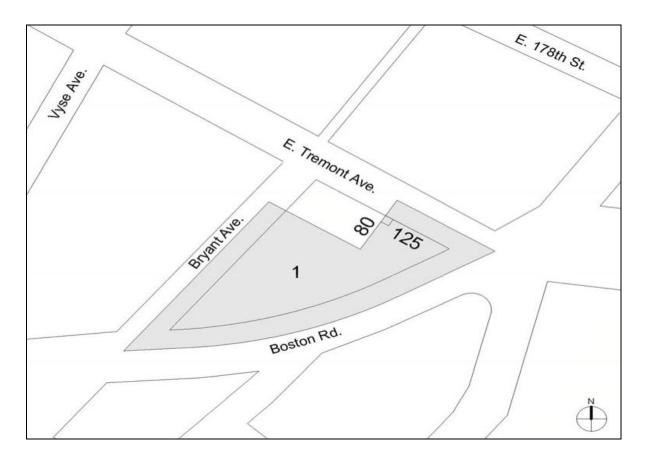
\* \* \*

#### **Bronx Community District 6**

In the R7A, R7D, R7X, <u>R8</u>, R8A and R8X Districts within the areas shown on the following Maps 1, 2, 3, 4, and 5 and 6:

\* \* \*

#### [PROPOSED MAP]



<u>Mandatory Inclusionary Housing area</u> see Section 23-154(d)(3) <u>Area 1 [date of adoption] – MIH Program Option 1 and Option 2</u>

Portion of Community District 6, The Bronx

### L.U. NO. 499 1932 BRYANT AVENUE

# **BRONX - CB 6**

Application submitted by Second Farms Neighborhood, HFDC pursuant to Sections 197-c and 201 of the New York City Charter for the grant of a special permit pursuant to Section 74-532 of the Zoning Resolution to waive the required off-street parking spaces for the existing developments on zoning lots Parcel 6 (Block 3131, Lot 20), Parcel 7 (Block 3136, Lot 1) and Parcel 8a (Block 3130, Lot 20), in connection with a proposed mixed-use development on property located at 1932 Bryant Avenue (Block 3005, Lot 65), in an R8 and R8/C2-4 Districts, within the Transit Zone, in an existing Large-Scale Residential Development generally bounded by Bryant Avenue, a line approximately 80 feet southwesterly of East Tremont Avenue, a line approximately 260 feet southeasterly of Vyse Avenue, East 178<sup>th</sup> Street, a line approximately 270 feet southeasterly of Vyse Avenue, East 179<sup>th</sup> Street, and Boston Road (Block 3005 Lot 65, Block 3130 Lot 20, Block 3130 Lot 100, Block 3131 Lot 20, Block 3136 Lot 1, and Block 3136 Lot 101), ) in R7-1, R8 and R8/C2-4 Districts.

# L.U. NO. 500 1932 BRYANT AVENUE

# **BRONX - CB 6**

# C 160368 ZSX

Application submitted by Second Farms Neighborhood, HFDC pursuant to Sections 197-c and 201 of the New York City Charter for the grant of a special permit pursuant to the following sections of the Zoning Resolution:

- 1. 78-312(c) to modify the rear yard requirements of Section 23-47 (Minimum Required Rear Yards), to allow minor variations in required rear yards on the periphery, and
- 78-312(d) to modify height and setback requirements of Section 23-64 (Basic Height and Setback Requirements) to allow minor variations in the front height and setback regulations on the periphery

of a proposed mixed-use development on property located at 1932 Bryant Avenue (Block 3005, Lot 65), in R8 and R8/C2-4 Districts, within an existing Large-Scale Residential Development generally bounded by Bryant Avenue, a line approximately

# C 160367 ZSX

80 feet southwesterly of East Tremont Avenue, a line approximately 135 feet southeasterly of Bryant Avenue, East Tremont Avenue, a line approximately 260 feet southeasterly of Vyse Avenue, East 178<sup>th</sup> Street, a line approximately 270 feet southeasterly of Vyse Avenue, East 179<sup>th</sup> Street, and Boston Road (Block 3005 Lot 65, Block 3130 Lot 20, Block 3130 Lot 100, Block 3131 Lot 20, Block 3136 Lot 1, and Block 3136 Lot 101), ) in R7-1, R8 and R8/C2-4 Districts.

# L.U. NOS. 506, 507, 508, 509, 510 AND 511 ARE RELATED L.U. NO. 506

### 550 WASHINGTON STREET/SPECIAL HUDSON RIVER PARK DISTRICT MANHATTAN - CB 2 N 160308 ZRM

Application submitted by the Department of City Planning pursuant to Section 201 of the New York City Charter, for an amendment of the Zoning Resolution of the City of New York, relating to Article VIII, Chapter 9 (Special Hudson River Park District) to establish the Special Hudson River Park District within Community District 2, Borough of Manhattan.

Matter in <u>underline</u> is new, to be added;
Matter in <del>strikeout</del> is old, to be deleted;
Matter within # # is defined in Section 12-10;
\* \* indicates where unchanged text appears in the Zoning Resolution

#### Article I: GENERAL PROVISIONS

#### **Chapter 1 - Title, Establishment of Controls and Interpretation of Regulations**

\* \* \*

11-122 Districts established

Special Purpose Districts

\* \* \*

Establishment of the Special Hillsides Preservation District

In order to carry out the special purposes of this Resolution as set forth in Article XI, Chapter 9, the #Special Hillsides Preservation District# is hereby established.

Establishment of the Special Hudson River Park District

In order to carry out the special purposes of this Resolution as set forth in Article VIII, Chapter 9, the #Special Hudson River Park District# is hereby established.

Establishment of the Special Hudson Square District

In order to carry out the special purposes of this Resolution as set forth in Article VIII, Chapter 8, the #Special Hudson Square District# is hereby established.

\* \* \*

#### **Chapter 2 – Construction of Language and Definitions**

12-10 DEFINITIONS

\* \* \*

Special Hillsides Preservation District

The "Special Hillsides Preservation District" is a Special Purpose District mapped in Staten Island designated by the letters "HS" in which special regulations set forth in Article XI, Chapter 9, apply.

#### Special Hudson River Park District

The "Special Hudson River Park District" is a Special Purpose District designated by the letters "HRP" in which special regulations set forth in Article VIII, Chapter 9, apply.

Special Hudson Square District

The "Special Hudson Square District" is a Special Purpose District designated by the letters "HSQ" in which special regulations set forth in Article VIII, Chapter 8, apply.

\* \* \*

#### Article VIII: SPECIAL PURPOSE DISTRICTS

#### Chapter 9: Special Hudson River Park District

# <u>89-00</u> GENERAL PURPOSES

The "Special Hudson River Park District" established in this Resolution is designed to promote and protect public health, safety, general welfare and amenity. These general goals include, among others, the following specific purposes:

- (a) <u>facilitate the repair and rehabilitation of piers</u>, <u>bulkheads and infrastructure</u> <u>within Hudson River Park</u>, and to facilitate their maintenance and development, <u>through the transfer of development rights within the Special Hudson River Park</u> <u>District</u>;
- (b) promote an appropriate range of uses that complements Hudson River Park and, to the extent housing is included, to serve residents of varied income levels; and

(c) promote the most desirable use of land and development in this area and thus to conserve the value of land and buildings and thereby protect the City's tax revenues.

## <u>89-01</u> <u>General Provisions</u>

The provisions of this Chapter shall apply within the #Special Hudson River Park District#. The regulations of all other Chapters of this Resolution are applicable, except as superseded, supplemented or modified by the provisions of this Chapter. In the event of a conflict between the provisions of this Chapter and other regulations of this Resolution, the provisions of this Chapter shall control. However, in #flood zones#, in the event of a conflict between the provisions of this Chapter and the provisions of Article VI, Chapter 4 (Special Regulations Applying in Flood Hazard Areas), the provisions of Article VI, Chapter 4, shall control.

# <u>89-02</u> Definitions

For the purposes of this Section, matter in italics is defined in Section 12-10 (DEFINITIONS) or within this Section.

# Granting site

Within the #Special Hudson River Park District#, the "granting site" is a #zoning lot#, within the area identified as "A1" on the map in the Appendix to this Chapter, upon which development is regulated by contract, lease, covenant, declaration or otherwise to assure compliance with the purposes of this Special District and from which #floor area# may be transferred.

# Receiving site

Within the #Special Hudson River Park District#, the "receiving site" is a #zoning lot#, within the area identified as "A2" on the map in the Appendix to this Chapter, to which #floor area# of the #granting site# may be transferred.

#### **District Plan and Maps**

The regulations of this Chapter are designed to implement the #Special Hudson River Park District# Plan. The District Plan includes the map, "Special Hudson River Park

District" in the Appendix to this Chapter which is hereby incorporated and made part of this Resolution for the purpose of specifying locations where special regulations and requirements set forth in this Chapter apply.

### 89-10 USE AND BULK REGULATIONS

The #use# and #bulk# regulations applicable to the #receiving site# shall be modified as follows:

(a) <u>C6-4 Districts</u>

The #use# and #bulk# regulations of the C6-4 District shall not apply. In lieu thereof, the #use# and #bulk# regulations of an M1-5 District shall apply.

(b) C6-3 and M1-5 Districts

The #use# and #bulk# regulations of the C6-3 and M1-5 Districts shall not apply. In lieu thereof, the #use# and #bulk# regulations of an M2-4 District shall apply.

However, on a #receiving site#, for any #development#, #enlargement# or #conversion# that is the subject of a special permit granted by the City Planning Commission pursuant to Section 89-21 (Transfer of Floor Area from Hudson River Park), the #use# and #bulk# regulations of the underlying C6-3, C6-4 or M1-5 District shall only apply to such approved #development#, #enlargement# or #conversion#.

# 89-20 SPECIAL PERMITS

#### **Transfer of Floor Area from Hudson River Park**

The City Planning Commission may permit a transfer of #floor area# from a #granting site# to a #receiving site#, may permit distribution of total allowable #floor area# of a #receiving site# without regard for zoning district boundaries, may permit that such

#receiving site# be treated as a single #zoning lot# for all purposes of this Resolution, and may modify #bulk# regulations for a #development#, #enlargement# or #conversion# located on such #receiving site#.

#### (a) Application requirements

<u>All applications for a special permit pursuant to this Section shall include the</u> <u>following:</u>

- (1) <u>a survey of the #granting site# illustrating existing #buildings# to remain</u> <u>on the #granting site# and zoning calculations indicating the #floor area#</u> <u>on the #granting site# and within such #buildings#;</u>
- (2) a survey of the #receiving site# and a site plan illustrating the proposed #development#, #enlargement# or #conversion# on such lot, and associated zoning calculations demonstrating compliance with the conditions and limitations set forth in this special permit;
- (3) drawings that illustrate any proposed #bulk# modifications for the proposed #development#, #enlargement# or #conversion# on the #receiving site#; and
- (4) a statement from the Hudson River Park Trust identifying improvements to be made to Hudson River Park, and indicating that the transfer of #floor area# pursuant to this Section, in combination with any other available funding, would be sufficient, according to the Trust's estimate, to complete such identified improvements.

# (b) <u>Conditions and limitations</u>

<u>All applications for a special permit pursuant to this Section shall comply with</u> <u>the following conditions:</u>

(1) the maximum #floor area# that may be transferred from the #granting site# shall be the maximum #floor area# permitted for the #granting site#

under the applicable district regulations if it were undeveloped, less the #floor area# of all #buildings# on such #granting site#;

- (2) the increase in #floor area# on the #receiving site# allowed by the transfer of #floor area# to such #receiving site# shall in no event exceed 20 percent of the maximum #floor area# permitted on such #receiving site# by the underlying district;
- (3) the transfer, once completed, shall irrevocably reduce the amount of #floor area# that can be utilized by the #granting site# by the amount of #floor area# transferred;
- (4) the #granting site# and location of identified improvements to be made to the Hudson River Park in connection with the proposed transfer of #floor area# are located in the same Community District as the #receiving site#, or within one-half mile of the #receiving site#;
- (5) if the proposed #development#, #enlargement# or #conversion# on the #receiving site# includes #residential floor area#, it shall provide #affordable housing# in accordance with Section 23-90 (Inclusionary Housing);
- (6) the portion of the #receiving site# located over West Houston Street shall not generate #floor area#, and no #floor area# shall be located directly above West Houston Street; and
- (7) the height and setback requirements of the applicable district shall apply to the portions of the #receiving site# located on each side of

the mapped #street lines# of West Houston Street.

#### (c) Findings

The Commission may grant the transfer of #floor area# and any associated #bulk# modifications, provided that:

- (1) such transfer of #floor area# will facilitate the repair, rehabilitation, maintenance and development of Hudson River Park, including its piers, bulkheads and infrastructure; and
- (2)the transfer of #floor area# will support the completion of improvements to Hudson River Park as identified in the statement submitted to the Commission by the Trust as part of this application; and
- (3)for the #receiving site#:
  - (i) the proposed configuration and design of #buildings#, including any associated structures and open areas, will result in a superior site plan, and such #buildings# and open areas will relate harmoniously with one another and with adjacent #buildings# and open areas;
  - (ii) the location and quantity of the proposed mix of #uses# will complement the site plan;
  - (iii) the proposed transfer of #floor area# and any modification to #bulk# regulations will not unduly increase the #bulk# of any #building# on the #receiving site# or unduly obstruct access of adequate light and air to the detriment of the occupants or users of #buildings# on the #block# or nearby #blocks#, or of people using the public #streets# and other public spaces;
  - (iv) such transferred #floor area# and any proposed modifications to <u>#bulk# are appropriate in relation to the identified improvements to</u>  $_{30}$

Hudson River Park; and

(v) any #affordable housing#, as defined in Section 23-90 (Inclusionary Housing), that is provided as part of the project will support the objectives of the Inclusionary Housing Program.

#### (d) Additional requirements

The City Planning Commission shall receive a copy of a transfer instrument legally sufficient in both form and content to effect such a transfer of #floor area#. Notices of the restriction upon further #development#, #enlargement# or #conversion# of the #granting site# and the #receiving site# shall be filed by the owners of the respective #zoning lots# in the Office of the Register of the City of New York (County of New York). Proof of recordation of the notices shall be submitted to the Chairperson of the City Planning Commission, in a form acceptable to the Chairperson.

Both the transfer instrument and the notices of restriction shall specify the total amount of #floor area# transferred and shall specify, by lot and block numbers, the #granting site# and the #receiving site# that are a party to such transfer.

On a #receiving site#, for any #development#, #enlargement# or #conversion# that is the subject of a special permit granted by the Commission pursuant to Section 89-21 (Transfer of Floor Area from Hudson River Park), the Department of Buildings shall not:

- (1) issue a building permit until the Chairperson of the Commission has certified that the owner of the #receiving site# and the Hudson River Park Trust have jointly executed documents sufficient to facilitate a payment schedule associated with the transfer of #floor area#; or
- (2) issue a temporary certificate of occupancy until the Chairperson of the Commission has certified that the Hudson River Park Trust has

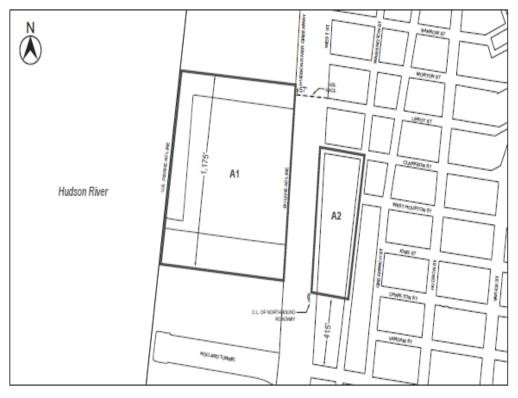
submitted a letter to the Chairperson confirming that payment of all required funds has been made by the owner of such #receiving site# to the Hudson River Park Trust, and that all required funding tools and/or payments are in satisfactory compliance with the executed payment schedule.

The Commission may prescribe additional appropriate conditions and safeguards to improve the quality of the #development#, #enlargement# or #conversion# and minimize adverse effects on the character of the surrounding area.

#### APPENDIX

Special Hudson River Park District Plan

Transfer of Floor Area - Granting and Receiving Sites



- Special Hudson River Park District
- Al Granting Site
- A2 Receiving Site

#### L.U. No. 507

### 550 WASHINGTON STREET/SPECIAL HUDSON RIVER PARK DISTRICT MANHATTAN - CB 2 C 160309 ZMM

Application submitted by SJC 33 Owner 2015 LLC pursuant to Section 197-c and 201 of the New York City Charter for the amendment of the Zoning Map, Section No. 12a:

- 1. changing from an M1-5 District to a C6-4 District property bounded by Clarkson Street, Washington Street, West Houston Street, and West Street;
- 2. changing from an M2-4 District to a C6-3 District property bounded by West Houston Street, Washington Street, a line 596 feet northerly of Spring Street, and West Street;
- changing from an M2-4 District to an M1-5 District property bounded by a line 596 feet northerly of Spring Street, Washington Street, a line 415 feet northerly of Spring Street, and West Street; and
- 4. establishing a Special Hudson River Park District (HRP) bounded by:
  - a. Clarkson Street, Washington Street, a line 415 feet northerly of Spring Street, and West Street; and
  - b. a line 57 feet northerly of the westerly prolongation of the northerly street line of Leroy Street, the U.S. Pierhead Line, a line 1118 feet southerly of the westerly prolongation of the northerly street line of Leroy Street, and the U.S. Bulkhead Line.

# L.U. No. 508

# 550 WASHINGTON STREET/SPECIAL HUDSON RIVER PARK DISTRICT MANHATTAN - CB 2 C 160310 ZSM

Application submitted by SJC 33 Owner 2015 LLC pursuant to Section 197-c and 201 of the New York City Charter for the grant of a special permit pursuant to Section 89-21 of the Zoning Resolution to allow the distribution of 200,000 square feet of floor area from a granting site (A1, Block 656, Lot 1) to a receiving site (A2, Block 596, Lot 1), and to modify the height and setback requirements of Sections 23-60 (Height and

Setback Regulations) and Section 43-40 (Height and Setback Regulations), the height factor requirements of 23-151 (Basic regulations for R6 through R9 Districts) and the rear yard requirements of Section 43-20 (Rear Yard Regulations), in connection with a proposed mixed use development, on property located at 550 Washington Street (Block 596, Lot 1), in C6-3, C6-4 and M1-5 Districts, within the Special Hudson River Park District.

#### L.U. No. 509

# 550 WASHINGTON STREET/SPECIAL HUDSON RIVER PARK DISTRICT MANHATTAN - CB 2 C 160311 ZSM

Application submitted by SJC 33 Owner 2015 LLC pursuant to Sections 197-c and 201 of the New York City Charter for the grant of a special permit pursuant to Sections 13-45 and 13-451 of the Zoning Resolution to allow an attended accessory parking garage with a maximum capacity of 236 spaces on portions of the ground floor and cellar of a proposed mixed use development (North Site), on property located at 550 Washington Street (Block 596, Lot 1), in C6-3, C6-4 and M1-5 Districts, within the Special Hudson River Park District.

#### L.U. No. 510

# 550 WASHINGTON STREET/SPECIAL HUDSON RIVER PARK DISTRICT MANHATTAN - CB 2 C 160312 ZSM

Application submitted by SJC 33 Owner 2015 LLC pursuant to Sections 197-c and 201 of the New York City Charter for the grant of a special permit pursuant to Sections 13-45 and 13-451 of the Zoning Resolution to allow an attended accessory parking garage with a maximum capacity of 372 spaces on portions of the ground floor and cellar of a proposed mixed use development (Center Site), on property located at 550 Washington Street (Block 596, Lot 1), in C6-3, C6-4 and M1-5 Districts, within the Special Hudson River Park District.

#### L.U. No. 511

# 550 WASHINGTON STREET/SPECIAL HUDSON RIVER PARK DISTRICT MANHATTAN - CB 2 C 160313 ZSM

Application submitted by SJC 33 Owner 2015 LLC pursuant to Sections 197-c and 201 of the New York City Charter for the grant of a special permit pursuant to Sections 13-45 and 13-451 of the Zoning Resolution to allow an attended accessory parking garage with a maximum capacity of 164 spaces on portions of the ground floor and cellar of a proposed mixed use development (South Site), on property located at 550 Washington Street (Block 596, Lot 1), in C6-3, C6-4 and M1-5 Districts, within the Special Hudson River Park District.

#### SUBCOMMITTEE ON LANDMARKS, PUBLIC SITING AND MARITIME USES

The Subcommittee on Landmarks, Public Siting and Maritime Uses will hold a public hearing on the following matter in the **Council Committee Room**, 16<sup>th</sup> **Floor**, 250 Broadway, New York City, New York 10007, commencing at 11:00 **A.M., Tuesday, November 1, 2016**:

#### L.U. No. 505 FERRARA BROS. LLC MARITIME LEASE BROOKLYN CB - 7 20

#### 20175115 PNK

Application pursuant to §1301 (2) (f) of the New York City Charter concerning a proposed maritime lease between the New York City Department of Small Business Services and the Ferrara Bros. LLC for approximately 103,000 square feet of land located at Block 644, Lot 50 along the waterfront and 3<sup>rd</sup> Avenue at 24<sup>th</sup> Street, Borough of Brooklyn.

#### SUBCOMMITTEE ON PLANNING, DISPOSITIONS AND CONCESSIONS

The Subcommittee on Planning, Dispositions and Concessions will hold a public hearing on the following matters in the **Council Committee Room**, 16th Floor, 250 **Broadway**, New York City, New York 10007, commencing at 1:00 P.M., Tuesday, November 1, 2016:

# L.U. No. 501 One Flushing

#### **QUEENS - CB 7**

Application submitted by the New York City Department of Housing Preservation and Development for an amendment to a previously approved tax exemption and approval for new real property tax exemption pursuant to Section 577 of the Private Housing Finance Law for an Exemption Area located at Block 5037, Lots 64 and 65, Borough of Queens, Community Board 7, Council District 20.

#### L.U. No. 502 TMN904 CLUSTER MANHATTAN - CBs 9 & 10

Application submitted by the New York City Department of Housing Preservation and Development pursuant to Article 16 of the General Municipal Law for approval of a real property tax exemption, waiver of the area designation requirement and waiver of Sections 197-c and 197-d of the New York City Charter, for properties located at 410-18 West 128<sup>th</sup> Street (Block 1954, Lot 55), 157 West 122<sup>nd</sup> Street (Block 1907, Lot 8), 116-18 West 129<sup>th</sup> Street (Block 1913, Lot 40 in part), and 111 West 131<sup>st</sup> Street (Block 1916, Lot 25), and approving the project as an urban development action area project, Community Boards 9 and 10, Council District 9, Borough of Manhattan.

# 20175107 HAQ

#### 20175108 HAM

#### L.U. No. 503 TMN904 Cluster MANHATTAN - CBs 9 & 10

Application submitted by the New York City Department of Housing Preservation and Development pursuant Article 16 of the General Municipal Law for approval of an urban development action area project, waiver of the area designation requirement and waiver of Sections 197-c and 197-d of the New York City Charter, for properties located at 410-18 West 128<sup>th</sup> Street (Block 1954, Lot 55), 157 West 122<sup>nd</sup> Street (Block 1907, Lot 8), 116-18 West 129<sup>th</sup> Street (Block 1913, Lot 40 in part), and 111 West 131<sup>st</sup> Street (Block 1916, Lot 25), and approving the project as an urban development action area project, Community Boards 9 and 10, Council District 9, Borough of Manhattan

# L.U. No. 513 Third Party Transfer

# **BROOKLYN - CB 5**

In Rem Action No. 51: Application submitted by the Department of Finance and the Department of Housing Preservation and Development, pursuant to §11-412.1 of the Administrative Code of the City of New York and Article 16 of the General Municipal Law for the transfer and disposition of property located in Council District 42, and related tax exemptions pursuant to §577 of the Private Housing Finance Law and §696 of the General Municipal Law.

# L.U. No. 514 Third Party Transfer

# MANHATTAN - CB 12

In Rem Action No. 42: Application submitted by the Department of Finance and the Department of Housing Preservation and Development, pursuant to §11-412.1 of the Administrative Code of the City of New York and Article 16 of the General Municipal Law for the transfer and disposition of property located in Council District 10, and related tax exemptions pursuant to §577 of the Private Housing Finance Law and §696 of the General Municipal Law.

# 20175111 HAK

20175112 HAM

# 20175109 HAM

# L.U. NOS. 515, 516, 517, 518, AND 519 ARE RELATED

#### L.U. NO. 515 Lexington Gardens II

# MANHATTAN - CB 11

# C 160336 ZMM

Application submitted by Lexington Gardens Owners LLC pursuant to Sections 197-c and 201 of the New York City Charter for an amendment of the Zoning Map, Section No. 6b:

- eliminating from within an existing R7-2 District a C1-5 District bounded by a line 100 feet westerly of Lexington Avenue, East 108<sup>th</sup> Street, Lexington Avenue, and East 107<sup>th</sup> Street;
- changing from an R7-2 District to an R9 District property bounded by a line 100 feet easterly of Park Avenue, East 108<sup>th</sup> Street, Lexington Avenue, and East 107<sup>th</sup> Street;
- 3. changing from a C8-4 District to an R9 District property bounded by the easterly boundary line of the New York Central Railroad Right-of-Way, East 108<sup>th</sup> Street, a line 100 feet easterly of Park Avenue, and East 107<sup>th</sup> Street; and
- 4. establishing within the proposed R9 District a C2-4 District bounded by the easterly boundary line of the New York Central Railroad Right-of-Way, East 108<sup>th</sup> Street, Lexington Avenue, and East 107<sup>th</sup> Street.

#### L.U. No. 516 Lexington Gardens II 1

# MANHATTAN - CB 11

N 160337 ZRM

Application submitted by the New York City Department of Housing Preservation and Development and Lexington Gardens Owners, LLC, pursuant to Section 201 of the New York City Charter, for an amendment of the Zoning Resolution of the City of New York, modifying Appendix F for the purpose of establishing a Mandatory Inclusionary Housing area, Borough of Manhattan, Community District 11.

Matter in <u>underline</u> is new, to be added; Matter in <del>strikeout</del> is to be deleted; Matter within # # is defined in Section 12-10; \* \* indicates where unchanged text appears in the Zoning Resolution

\* \* \*

#### **APPENDIX F**

**Inclusionary Housing Designated Areas and Mandatory Inclusionary Housing Areas** 



# MANHATTAN

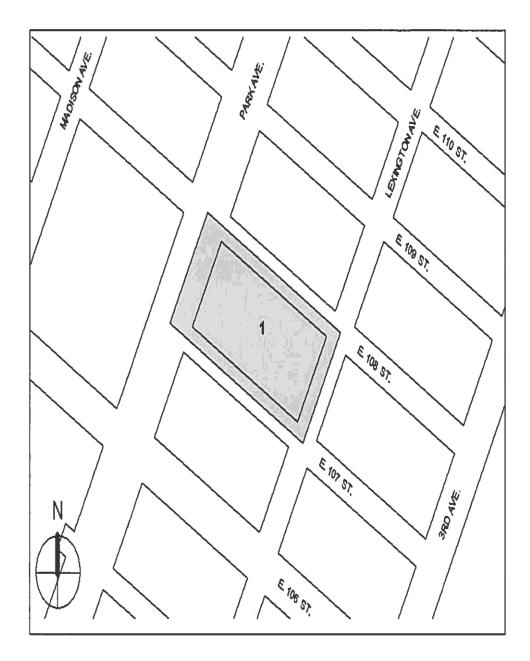
#### Manhattan Community Districts 9, 10 and 11

\* \* \*

In th R9 District within the areas shown on the following Map 3:

Map 3. (date of adoption)

#### [PROPOSED MAP]



Mandatory Inclusionary Housing area see Section 23-154{d){3} Area 1 (date of adoption) — MIH Program Option 2

Portion of Community District 11, Manhattan

# L.U. No. 517 Lexington Gardens II

# MANHATTAN - CB 11

Application submitted by Lexington Gardens Owners LLC pursuant to Sections 197-c and 201 of the New York City Charter for the grant of a special permit pursuant to Section 74-743(a)(2) of the Zoning Resolution to modify the height and setback requirements of Section 23-66 (Height and Setback Requirements for Quality Housing Buildings) and Section 35-65 (Height and Setback Requirements for Quality Housing Buildings), and the Street wall location requirements of Section 35-651 (Street Wall Location), in connection with a proposed mixed-use development on property bounded by Park Avenue, East 108<sup>th</sup> Street, Lexington Avenue, and East 107<sup>th</sup> Street (Block 1635, Lots 1, 7, 16 & 17), in an R9/C2-4 District, within a Large-Scale General Development.

# L.U. No. 518 Lexington Gardens II

### **MANHATTAN - CB 11**

#### C 160339 ZSM

Application submitted by Lexington Gardens Owners LLC pursuant to Sections 197-c and 201 of the New York City Charter for the grant of a special permit pursuant to Section 74-532 of the Zoning Resolution to waive 103 required off-street parking spaces including 25 required off-street parking spaces for an existing development on the zoning lot, in connection with a proposed mixed-use development on property bounded by Park Avenue, East 108<sup>th</sup> Street, Lexington Avenue, and East 107<sup>th</sup> Street (Block 1635, Lots 1, 7, 16 & 17), in an R9/C2-4 District, within the Transit Zone, in a Large-Scale General Development.

# C 160338 ZSM

# L.U. No. 519 Lexington Gardens II

# MANHATTAN - CB 11

# C 160340 HAM

Application submitted by the New York City Department of Housing Preservation and Development (HPD):

- 1) pursuant to Article 160 of the General Municipal Law of New York State for:
  - a) The designation of property located at 1461 Park Avenue (Block 1635, Lot 1) as an Urban Development Action Area; and
  - b) an Urban Development Action Area Project for such area; and
- 2) pursuant to Section 197-c of the New York City Charter for the disposition of such property to a developer to be selected by HPD;

to facilitate an affordable housing development containing approximately 390 dwelling units, approximately 3,201 square feet of commercial space and approximately 38,053 square feet of community facility space, in Borough of Manhattan, Community District 11.

# LAND USE COMMITTEE

The Land Use Committee will hold a meeting in the **Committee Room, City Hall,** New York City, New York 10007, commencing at **11:00 A.M. on Thursday, November 3, 2016**, to consider all items reported out of the Subcommittees at the meetings held on Tuesday, November 1, 2016, and conduct such other business as may be necessary.