

COUNCIL OF THE CITY OF NEW YORK

REVISED CALENDAR OF THE LAND USE COMMITTEE FOR THE WEEK OF SEPTEMBER 5, 2016 - SEPTEMBER 9, 2016

DAVID G. GREENFIELD, Chair, Land Use Committee

DONOVAN J. RICHARDS, Chair, Subcommittee on Zoning and Franchises

PETER KOO, *Chair*, Subcommittee on Landmarks, Public Siting and Maritime Uses

INEZ DICKENS, *Chair*, Subcommittee on Planning, Dispositions and Concessions

http://legistar.council.nyc.gov/Calendar.aspx

SUBCOMMITTEE ON ZONING AND FRANCHISES

The Subcommittee on Zoning and Franchises will hold a public hearing on the following matters in the **Council Chambers, City Hall,** New York City, New York 10007, commencing at **9:30 A.M., Wednesday, September 7, 2016:**

L.U. NO. 435 WINE 34

MANHATTAN - CB 6

Application pursuant to Section 20-226 of the Administrative Code of the City of New York, concerning the petition of VER34 LLC, d/b/a Wine 34, for a new revocable consent to establish, maintain and operate a small unenclosed sidewalk café located at 127 East 34th Street.

L.U. No. 436 Duke of Montrose

BROOKLYN - CB 6

Application pursuant to Section 20-226 of the Administrative Code of the City of New York, concerning the petition of Duke of Montrose, Inc., d/b/a Duke of Montrose, for a new revocable consent to establish, maintain and operate an unenclosed sidewalk café located at 47 5th Avenue.

L.U. No. 458 Altus Café

MANHATTAN - CB 12

Application pursuant to Section 20-226 of the Administrative Code of the City of New York, concerning the petition of Carnival Latin Bistro Corp., d/b/a Altus Café, for a new revocable consent to establish, maintain and operate an unenclosed sidewalk café located at 4325 Broadway.

20165639 TCM

20165477 TCK

20165640 TCM

2

L.U. No. 459 LA PINTA MEXICAN CUISINE **MANHATTAN - CB 12**

Application pursuant to Section 20-226 of the Administrative Code of the City of New York, concerning the petition of La Fiesta 95, Inc., d/b/a/ La Pinta Mexican Cuisine, for a new revocable consent to establish, maintain and operate an unenclosed sidewalk café located at 711 West 181st Street.

L.U. No. 460 **POLPETTE**

MANHATTAN - CB7

Application pursuant to Section 20-226 of the Administrative Code of the City of New York, concerning the petition of Nicky Meatballs, Inc., d/b/a Polpette, for the renewal of a revocable consent to continue to maintain and operate an unenclosed sidewalk café located at 483 Amsterdam Avenue.

L.U. No. 461 HARU

MANHATTAN - CB 4

Application pursuant to Section 20-226 of the Administrative Code of the City of New York, concerning the petition of Haru Chelsea Corp., d/b/a Haru, for a new revocable consent to establish, maintain and operate a small unenclosed sidewalk café located at 176 8th Avenue.

L.U. No. 462 **BENVA BAKERY**

MANHATTAN - CB7

Application pursuant to Section 20-226 of the Administrative Code of the City of New York, concerning the petition of Benva Bakery, LLC, d/b/a Benva Bakery, for a new revocable consent to establish, maintain and operate an unenclosed sidewalk café located at 440 Amsterdam Avenue.

20175006 TCM

20165487 TCM

20165652 TCM

20165602 TCM

L.U. NO. 463 BILLS BAR & BURGER

MANHATTAN - CB 2

Application pursuant to Section 20-226 of the Administrative Code of the City of New York, concerning the petition of Bill's 22 Ninth Avenue, LLC, d/b/a Bills Bar & Burger, for a new revocable consent to establish, maintain and operate an unenclosed sidewalk café located at 22 9th Avenue.

L.U. No. 437 625 West 57TH Street

MANHATTAN - CB 4

Application submitted by Durst Pyramid LLC, pursuant to Section 201 of the New York City Charter, for an amendment of the Zoning Resolution of the City of New York, modifying the provisions of Article IX, Chapter 6 (Special Clinton District), Borough of Manhattan.

Matter in <u>underline</u> is new, to be added; Matter in strikeout is to be deleted; Matter within # # is defined in Section 12-10; * * * indicates where unchanged text appears in the Zoning Resolution

Article IX: Special Purpose District Chapter 6: Special Clinton District

* * *

96-34 Special Regulations in Northern Subarea C1

In Area C1–1, within Within Northern Subarea C1, Special Use Regulations Areas C1– <u>1 and C1-2</u>, as shown on the map in Appendix A, the following of this Chapter, are subject to the special #use# regulations of this Section. In addition, the special Inclusionary Housing regulations, #use# and special permit regulations set forth in this Section shall apply: in Area C1-1.

20165650 TCM

N 160069 ZRM

(a) Inclusionary Housing Program

The boundaries of the #Inclusionary Housing designated area# within the #Special Clinton District# are shown on Map 2 in Manhattan Community District 4, in APPENDIX F of this Resolution. Such area shall be an #Inclusionary Housing designated area#, pursuant to Section 12-10 (DEFINITIONS), for the purpose of making the Inclusionary Housing Program regulations of Section 23-90, inclusive, applicable as modified within the Special District.

Within such #Inclusionary Housing designated area# the following special regulations shall apply. The #residential floor area# of the #zoning lot# may be increased by 1.25 square feet for each square foot of #low income floor area# provided, or by 0.625 square feet for each one square foot of #middle income floor area# provided, up to the maximum #floor area# set forth in Section 23-952 (Floor area compensation in Inclusionary Housing designated areas). However, the amount of #low income floor area# plus half the amount of #middle income floor area# required to receive such #floor area compensation# need not exceed 20 percent of the total #floor area#, exclusive of ground floor non-#residential floor area# on the #compensated zoning lot#, provided that no more than 8,000 square feet of #middle income floor area# may be included within this calculation.

(b) Special #use# regulations

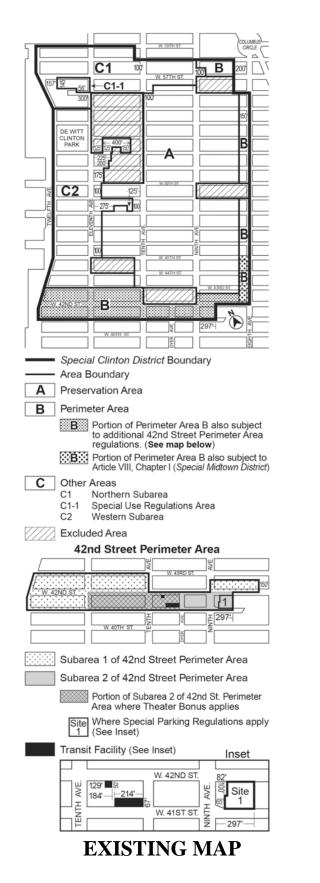
- (1) <u>In Special Use Regulations Areas C1-1 and C1-2, t</u>The following #uses# shall be permitted below the level of the lowest floor occupied by #dwelling units#:
 - (i) automobile showrooms or sales with preparation of automobiles for delivery; and
 - (ii) automobile repairs.
- (2) #Transient hotels# shall not be permitted within the portion of Area C1-1 that is located between Eleventh Avenue and a line 250 feet west of Eleventh Avenue, and in the portion located between West 57th Street and a line 100 feet south of West 57th Street, except by special permit of the City Planning Commission, pursuant to the provisions of this paragraph (b)(2).

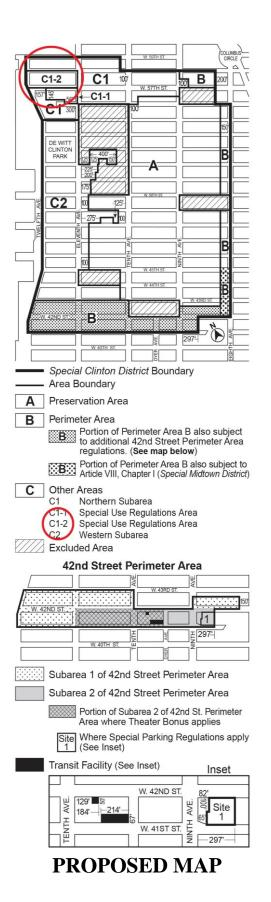
The City Planning Commission may permit #transient hotels#, resulting from a #development#, #enlargement#, #extension# or change of #use#, provided that the Commission shall find that such #transient hotel# is so located as to not impair the essential character of, or the future use or development of the surrounding area.

The Commission may prescribe appropriate conditions and safeguards to minimize adverse effects on the character of the surrounding area.

* * *

Appendix A - Special Clinton District Map





* * *

•

6

L.U. No. 438 Adorama

MANHATTAN - CB 5

Application submitted by 42 West 18th Realty Corp. pursuant to Section 197-c and 201 of the New York City Charter, for the grant of a special permit pursuant to Section 74-711 (Landmark Preservation In all Districts) of the Zoning Resolution to modify height and setback requirements, rear yard requirements, and minimum distance between buildings requirements, to facilitate a mixed-use development on property located at 38-42 West 18th Street (Block 819, Lots 14, 15 and 66), in a C6-4A District, within the Ladies Mile Historic District.

L.U. No. 439

38th Street and 31st Avenue Rezoning QUEENS - CB 1 C 150135 ZMQ

Application submitted by 30-70 Astoria, LLC, pursuant to Sections 197-c and 201 of the New York City Charter for an amendment of the Zoning Map, Section No. 9a, by changing from an R5B District to an R6B District property bounded by a line 140 feet northwesterly of 38th Street, a line 420 feet northeasterly of 31st Avenue, a line midway between 37th Street and 38th Street, and a line 100 feet northeasterly of 31st Avenue.

PRECONSIDERED L.U. 1775 GRAND CONCOURSE TEXT AMENDMENT BRONX - CB 5 N 160179 ZRX

Application submitted by 1775 Grand Concourse, LLC, pursuant to Section 201 of the New York City Charter, for an amendment of the Zoning Resolution of the City of New York modifying Article XII, Chapter 2 (Special Grand Concourse Preservation District) and Appendix A to permit indirectly illuminated signs on the Grand Concourse street frontage of specified Commercial Infill Sites in the Borough of the Bronx, Community District 5.

Matter in <u>underline</u> is new, to be added;
Matter in strikeout is to be deleted;
Matter within # # is defined in Section 12-10;
* * indicates where unchanged text appears in the Zoning Resolution

Article XII SPECIAL PURPOSE DISTRICTS

Chapter 2 Special Grand Concourse Preservation District

* * *

122-20 SPECIAL SIGN REGULATIONS

In order to enhance the visual quality of the Special District, the applicable #sign# regulations of the underlying districts are modified, as follows:

- (a) Within the Limited Commercial Areas, only one #sign#, other than an #advertising sign#, with a surface area not exceeding 12 square feet, shall be permitted per #commercial use#. Such #signs# shall be located in a #sign band#, on the flap of a canopy, or as allowed under paragraph (d) of this Section. The height of such #signs# shall be not more than 24 inches and the letter sizes shall be restricted to a height of 12 inches. Except as provided in paragraph (d), all such #signs# may not project from the vertical surface of a #building# more than 18 inches.
- (b) Within the Commercial Extension Areas, no #signs# and no #display windows# shall be permitted on a #building or other structure# within 50 feet of the Grand Concourse. #Commercial uses# which are located on a cross-street beyond a distance of 50 feet from the Grand Concourse #street line#, shall comply with the #sign# regulations applicable to the underlying #Commercial District#.
- (c) On Commercial Infill Sites, the maximum surface area to be occupied by a #sign#, other than an #advertising sign#, shall be three square feet for every five feet of store frontage or 12 square feet, whichever is greater. Such #signs# shall be located in a #sign band# or on the flap of a canopy, or as allowed under paragraph (d). On portions of Commercial Infill Sites more than 50 feet from the Grand Concourse, the signage regulations of a C1 District shall apply.

- (d) Except in C1 Districts, no #sign# may be located so as to obscure any decorative lintel, cornice or other architectural detail. In the event that compliance with this requirement does not provide adequate surface area for the allowable #sign#, as defined in paragraph (a) of this Section, a projecting #sign# may be permitted by the Commissioner of Buildings provided that no such #sign# shall project from the vertical surface of a #building# more than 18 inches.
- (e) Except in C1 Districts, no banners, pennants, #flashing# or #illuminated signs# shall be permitted anywhere within the Special District. In addition, within <u>Commercial Infill Sites north of the Cross Bronx Expressway, as shown on the map in Appendix A of this Chapter, #signs with indirect illumination# shall be permitted on the Grand Concourse #street# frontage of a #building#.</u>
- (f) Within the Limited Commercial Areas, Commercial Infill Sites, and Commercial Extension Areas within 50 feet of the Grand Concourse, window graphics shall occupy not more than 20 percent of a window. Display lettering more than three inches high shall be considered as a #sign#.
- (g) All lawfully existing #non-conforming signs# located within the Special District shall be terminated one year after September 28, 1989.

* * *

PRECONSIDERED L.U. NOS. <u>C 160103 ZMQ, N 160101 ZRQ, N 160102 ZRQ ARE RELATED</u> BARNETT AVENUE REZONING

These items which were scheduled for public hearing September 7, 2016 have been removed from the Calendar and laid over until the next regularly scheduled Subcommittee on Zoning & Franchises meeting.

L.U. No. 432

The public hearing on this item was held on August 9, 2016 and <u>closed</u>. This item was laid over by the Subcommittee on Zoning and Franchises

EAST HOUSTON STREET REZONING MANHATTAN - CD 3 C 160137 ZMM

Application submitted by SMBRO Rivington, LLC pursuant to Sections 197-c and 201 of the New York City Charter for an amendment of the Zoning Map, Section No. 12c:

- 1. eliminating from an existing R8A District, a C1-5 District bounded by East Houston Street, a line midway between Clinton Avenue and Attorney Street, a line 100 feet southerly of East Houston Street, and a line midway between Suffolk Street and Clinton Street; and
- 2. establishing within an existing R8A District, a C2-5 District bounded by East Houston Street, a line midway between Clinton Avenue and Attorney Street, a line 100 feet southerly of East Houston Street, and Norfolk Street.

SUBCOMMITTEE ON LANDMARKS, PUBLIC SITING AND MARITIME USES

The Subcommittee on Landmarks, Public Siting and Maritime Uses will hold a public hearing on the following matters in the **Council Committee Room**, 14th **Floor**, 250 Broadway, New York City, New York 10007, commencing at 11:00 **A.M.**, Wednesday, September 7, 2016:

L.U. No. 440 CHURCH OF ST. JOSEPH OF THE HOLY FAMILY MANHATTAN - CB 9 20175028 HKM (N 170007 HKM)

The proposed designation by the Landmarks Preservation Commission [DL-488/LP-0303] pursuant to Section 3020 of the New York City Charter of the landmark designation of the Church of St. Joseph of the Holy Family located at 401-403 West 125th Street (aka 401-403 Dr. Martin Luther King Jr. Boulevard, 140-148 Morningside Avenue) (Block 1966, Lot 67 in part), as an historic landmark.

L.U. No. 441

ST. PAUL ROMAN CATHOLIC CHURCH MANHATTAN - CB 11 20175029 HKM (N 170008 HKM)

The proposed designation by the Landmarks Preservation Commission [DL-488/LP-0291] pursuant to Section 3020 of the New York City Charter of the landmark designation of St. Paul Roman Catholic Church located at Block 1645, Lot 7 in part, as an historic landmark.

L.U. No. 442

(FORMER) FIREHOUSE, ENGINE COMPANY 29 MANHATTAN - CB 1 20175034 HKM (N 170009 HKM)

The proposed designation by the Landmarks Preservation Commission [DL-488/LP-2564] pursuant to Section 3020 of the New York City Charter of the landmark designation of the (Former) Firehouse, Engine Company 29, located at 160 Chambers Street (Block 137, Lot 25), as an historic landmark.

L.U. No. 443 315 BROADWAY BUILDING MANHATTAN - CB 1 20175027 HKM (N 170010 HKM)

The proposed designation by the Landmarks Preservation Commission [DL-488/LP-1756] pursuant to Section 3020 of the New York City Charter of the landmark designation of the 315 Broadway Building, located at 315 Broadway (Block 151, Lot 29), as an historic landmark.

L.U. No. 444

GEORGE WILLIAM AND ANNA CURTIS HOUSE STATEN ISLAND - CB 1 20175030 HKR (N 170011 HKR)

The proposed designation by the Landmarks Preservation Commission [DL-488/LP-0339] pursuant to Section 3020 of the New York City Charter of the landmark designation of George William and Anna Curtis House, located at 234 Bard Avenue (Block 138, Lot 166), as an historic landmark.

L.U. No. 445

St. John's Protestant Episcopal Church RectorySTATEN ISLAND - CB 120175031 HKR (N 170012 HKR)

The proposed designation by the Landmarks Preservation Commission [DL-488/LP-0375] pursuant to Section 3020 of the New York City Charter of the landmark designation of St. John's Protestant Episcopal Church Rectory, located at 1333 Bay Street (aka 1333-1337 Bay Street) (Block 2832, Lot 12), as an historic landmark.

L.U. No. 446 92 HARRISON STREET HOUSE STATEN ISLAND - CB 1 20175032 HKR (N 170013 HKR)

The proposed designation by the Landmarks Preservation Commission [DL-488/LP-1218] pursuant to Section 3020 of the New York City Charter of the landmark designation of the 92 Harrison Street House, located at 92 Harrison Street (Block 531, Lot 1), as an historic landmark.

L.U. No. 447 PRINCE'S BAY LIGHTHOUSE COMPLEX STATEN ISLAND - CB 3 20175033 HKR (N 170014 HKR)

The proposed designation by the Landmarks Preservation Commission [DL-488/LP-0392] pursuant to Section 3020 of the New York City Charter of the landmark designation of Prince's Bay Lighthouse Complex, located at 6204 Hylan Boulevard (Block 7644, Lot 100 in part), as an historic landmark.

SUBCOMMITTEE ON PLANNING, DISPOSITIONS AND CONCESSIONS

The Subcommittee on Planning, Dispositions and Concessions will hold a public hearing on the following matters in the **Council Committee Room**, 16th Floor, 250 **Broadway**, New York City, New York 10007, commencing at 1:00 P.M., Wednesday, September 7, 2016:

L.U. NOS. 448, 449, 450, 451, AND 452 ARE RELATED L.U. NO. 448 LA CENTRAL

BRONX - CB 1

Application submitted by the New York City Department of Housing Preservation and Development pursuant to Sections 197-c and 201 of the New York City Charter for the amendment of the Zoning Map, Section No. 6a:

- 1. changing from an M1-1 District to a C6-2 District property bounded by Bergen Avenue and its northeasterly centerline prolongation, Brook Avenue, the centerline of a Rail Road Right-Of-Way, and the northwesterly prolongation of the northerly street line of former 150th Street; and
- 2. changing from a C4-4 District to a C6-2 District property bounded by Bergen Avenue, the northwesterly prolongation of the northerly street line of former 150th Street, the centerline of a Rail Road Right-Of-Way, and a line 90 feet northeasterly of East 149th Street.

L.U. No. 449 La Central

BRONX - CB 1

Application submitted by the NYC Department of Housing Preservation and Development pursuant to Section 201 of the New York City Charter, for an amendment of the Zoning Resolution of the City of New York, to establish a Mandatory Inclusionary Housing area, Borough of the Bronx.

Matter in <u>underline</u> is new, to be added; Matter in strikeout is to be deleted;

N 160269 ZRX

C 160267 ZMX

Matter within # # is defined in Section 12-10; * * indicates where unchanged text appears in the Zoning Resolution

* * *

APPENDIX F

Inclusionary Housing Designated Areas and Mandatory Inclusionary Housing Areas

* * *

THE BRONX

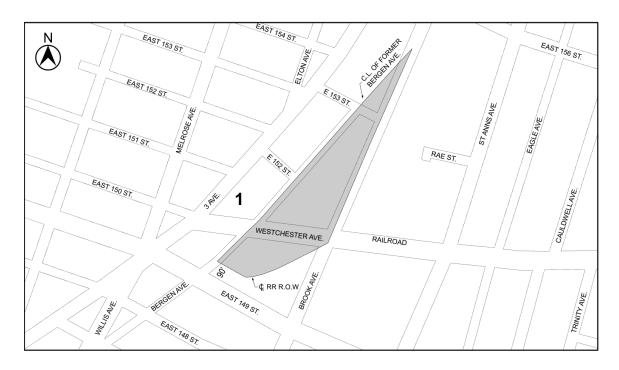
The Bronx Community District 1

In the #Special Harlem River Waterfront District# (see Section 87-20) and in the R7A, R7X, <u>R8</u> and R8A Districts within the areas shown on the following Maps 1 and 2:

* * *

Map 2 - (date of adoption)

[PROPOSED MAP]



■ <u>Mandatory Inclusionary Housing area</u> see Section 23-154(d)(3) Area 1 (date of adoption) — MIH Program Option 1 and 2

Portion of Community District 1, The Bronx

* * *

L.U. NO. 450 LA CENTRAL

BRONX - CB 1

C 160268 HAX

Application submitted by the New York City Department of Housing Preservation and Development (HPD).

- 1) Pursuant to Article 16 of the General Municipal Law of New York State for:
 - a) The designation of properties located at Bergen Avenue and Westchester Avenue (Block 2361, Lots 1, 25, 26, and 50 and Block 2294, Lot 32), and 503 East 153 Street (Block 2363, Lot 1) as an Urban Development Action Area; and

b) Urban Development Action Area Project for such area; and

2) Pursuant to Section 197-c of the New York City Charter for the disposition of such property to a developer to be selected by HPD;

to facilitate development of five mixed-use buildings containing approximately 831 affordable dwelling units, 160 supportive housing units, commercial space and community facility space in Community District 1.

L.U. No. 451 La Central

BRONX - CB 1

C 160270 ZSX

Application submitted by the New York City Department of Housing Preservation and Development pursuant to Sections 197-c and 201 of the New York City Charter for the grant of a special permit pursuant to Section 74-743(a)(1) to allow the distribution of required open space without regard to zoning lot lines; and Section 74-743(a)(2) to allow the location of buildings without regard to applicable yard requirements of Sections 23-47 and 35-50 and height and setback regulations of Sections 23-62, 23-64, and 33-43; in connection with a proposed mixed-use development, on property generally bounded by Bergen Avenue and its northeasterly centerline prolongation, Brook Avenue and East 149th Street (Block 2294, Lot 32, Block 2361, Lots 1, 25, 26, & 50, Block 2263, Lot 1), in a C6-2 District, within a Large-Scale General Development, in Community District 1.

L.U. No. 452 La Central

BRONX - CB 1

Application submitted by the New York City Department of Housing Preservation and Development pursuant to Section 197-c and 201 of the New York City Charter for the grant of a special permit pursuant to Section 74-744(b) of the Zoning Resolution to modify the use location requirements of Section 32-422 (Location of floors occupied by commercial uses) to allow Use Group 10 (television studio offices) on portions of the 2nd floor of the proposed building (Building B) on Parcel A, in connection with a proposed mixed-use development, on property generally bounded by Bergen Avenue and its northeasterly centerline prolongation, Brook Avenue and East 149th Street (Block 2294, Lot 32, Block 2361, Lots 1, 25, 26, & 50, and Block 2263, Lot 1), in a C6-2 District, within a Large-Scale General Development in Community District 1.

C 160271 ZSX

L.U. NO. 427 HOPE EAST OF FIFTH RESYNDICATION MANHATTAN - CB 11 20175

Application submitted by the New York City Department of Housing Preservation and Development pursuant to Article 16 of the General Municipal Law for approval of an urban development action area project and waiver of the area designation requirement and Sections 197-c and 197-d of the New York City Charter for property located at 212 East 117th Street (Block 1666, Lot 41), in Community Board 11, Council District 8, Borough of Manhattan.

L.U. NO. 428 Blake Hendrix

BROOKLYN - CB 5

20175024 HAK

Application submitted by the New York City Department of Housing Preservation and Development pursuant to Article XI of the Private Housing Finance Law and Article 16 of the General Municipal Law for approval of a real property tax exemption, an urban development action area project, waiver of the area designation requirement and Sections 197-c and 197-d of the New York City Charter for properties located at Block 4050, Lot 25, Block 4067, Lot 8, Block 4058, Lot 18, Block 4081, Lot 23, Block 4065, Lot 22, Block 3767, Lots 10-13, Block 4060, Lot 16, and Block 4062, Lot 30, Community Board 5, Council District 42, Borough of Brooklyn.

L.U. NO. 453 Southeastern Queens Vacant Homes Project Cluster 4, CD 27

QUEENS - CBs 12 and 13

Application submitted by the New York City Department of Housing Preservation and Development pursuant to Section 696 of Article 16 of the General Municipal Law for approval of a real property tax exemption, an urban development action area project, waiver of the area designation requirement and Sections 197-c and 197-d of the New York City Charter for properties located at 223-19 111th Avenue (Block 11206, Lot 67), 114-26 208th Street (Block 11026, Lot 379), 197-18 116th Avenue (Block 11069, Lot 198), 190-17 115th Drive (Block 11033, Lot 69), 117-27 204th Street (Block 12634,

20175039 HAQ

20175023 HAM

19

Lot 24), 198-14 119th Avenue (Block 12654, Lot 7), 190-01 118th Road (Block 12605, Lot 39), 186-20 Foch Boulevard (Block 12438, Lot 142), 177-48 Baisley Boulevard (Block 12462, Lot 12), 177-19 120th Avenue (Block 12469, Lot 137), 171-48 119th Road (Block 12375, Lot 85), 168-32 119th Avenue (Block 12370, Lot 16), and 168-31 118th Road (Block 12368, Lot 53), in Community Boards 12 and 13, Council District 27, Borough of Queens.

L.U. No. 454 Southeastern Queens Vacant Homes Project Cluster 1, CD 21

QUEENS - CB 3

Application submitted by the New York City Department of Housing Preservation and Development pursuant to Section 696 of Article 16 of the General Municipal Law for approval of a real property tax exemption, an urban development action area project, and waiver of the area designation requirement and Sections 197-c and 197-d of the New York City Charter for property located at 32-10 102nd Street (Block 01696, Lot 9), in Community Board 3, Council District 21, Borough of Queens.

L.U. No. 455 Southeastern Queens Vacant Homes Project Cluster 2, CD 23

QUEENS - CB 13

Application submitted by the New York City Department of Housing Preservation and Development pursuant to Section 696 of Article 16 of the General Municipal Law for approval of a real property tax exemption, an urban development action area project, and waiver of the area designation requirement and Sections 197-c and 197-d of the New York City Charter for property located at 89-55 208th Street (Block 10573, Lot 43), in Community Board 13, Council District 23, Borough of Queens.

20175036 HAQ

20175037 HAQ

L.U. No. 456 Southeastern Queens Vacant Homes Project Cluster 3, CD 24

QUEENS - CB 8

20175038 HAQ

Application submitted by the New York City Department of Housing Preservation and Development pursuant to Section 696 of Article 16 of the General Municipal Law for approval of a real property tax exemption, an urban development action area project, and waiver of the area designation requirement and Sections 197-c and 197-d of the New York City Charter for property located at 80-44 162nd Street (Block 06856, Lot 59), in Community Board 8, Council District 24, Borough of Queens.

L.U. No. 457 Southeastern Queens Vacant Homes Project Cluster 5, CD 31

QUEENS - CBs 12 and 13

20175040 HAQ

Application submitted by the New York City Department of Housing Preservation and Development pursuant to Section 696 of Article 16 of the General Municipal Law for approval of a real property tax exemption, an urban development action area project, and waiver of the area designation requirement and Sections 197-c and 197-d of the New York City Charter for properties located at 144-41 158th Street (Block 15013, Lot 4), 171-15 144th Avenue (Block 12594, Lot 16), and 222-33 143rd Road (Block 13086, Lot 57), in Community Boards 12 and 13, Council District 31, Borough of Queens.

LAND USE COMMITTEE

The Land Use Committee will hold a meeting in the **Committee Room, City Hall,** New York City, New York 10007, commencing at **11:00 A.M. on Thursday, September 8, 2016**, to consider all items reported out of the Subcommittees at the meetings held on Wednesday, September 7, 2016, and conduct such other business as may be necessary.